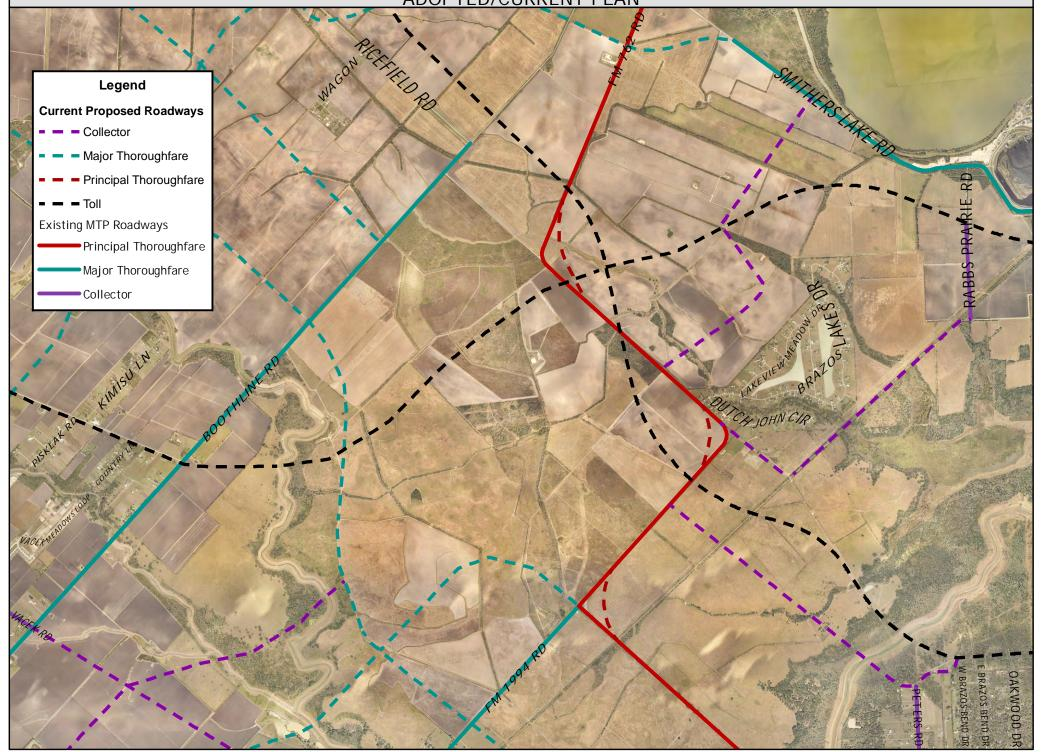
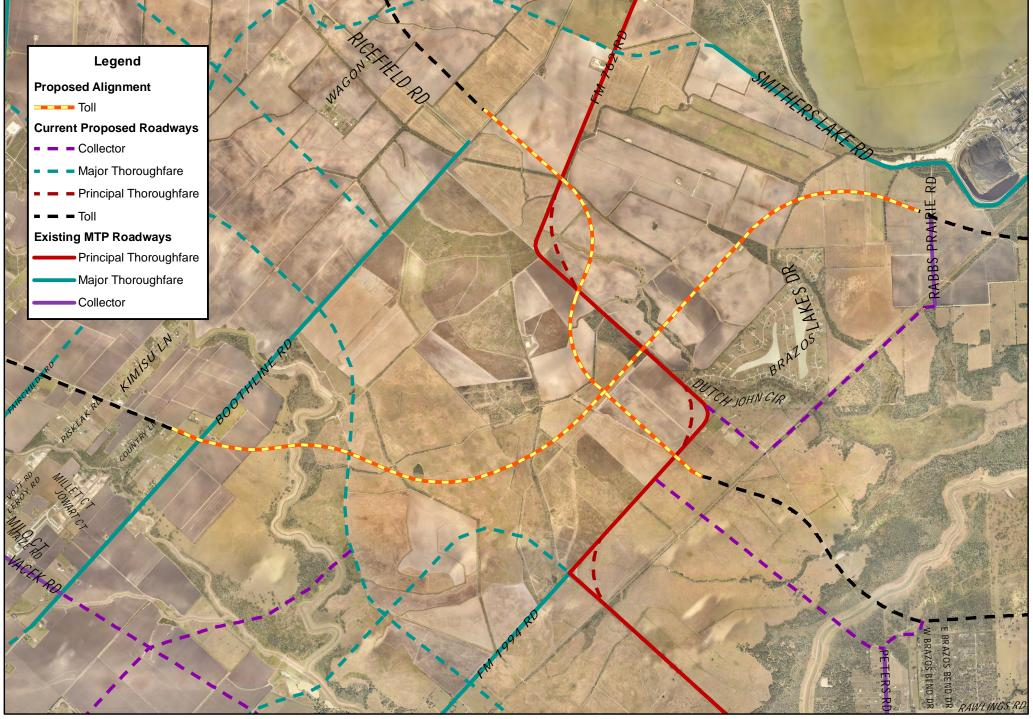
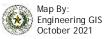
Major Thoroughfare Plan - Grand Parkway and Fort Bend Parkway Toll Road ADOPTED/CURRENT PLAN



PROPOSED PLAN





Major Thoroughfare Plan Proposed Amendment



ÂN

This Geographic Information Systems (GIS) Data is a public resource of general information. The information contained was generated from GIS data maintained by Fort Bend County and different sources and agencies. The County of Fort Bend makes no warranty, representation, or guarantee as to the content sequence, accuracy, timeliness, or completeness of any of the spatial data or database information provided herein. The County of Fort Bend shall assume no liability for any errors, omissions, or inaccuracies in the information provided regridess of how out decision made or action taken or not taken by any person relying on any information or data furnished within. If any errors are detected, please contact the GIS Division of Fort Bend County Engineering so they may be corrected.