

J. Stacy Slawinski, P.E. County Engineer

February 20, 2023

Judge KP George Fort Bend County Judge 301 Jackson Street Richmond, Texas 77469

RE: Major Thoroughfare Plan modifications to Williams School Road at State Highway 36 in the unincorporated area of Fort Bend County

Dear Judge George:

Fort Bend County Engineering respectfully requests modifications to the Fort Bend County Major Thoroughfare Plan (MTP). This thoroughfare does not lie within any ETJ, therefore coordination with a municipal agency was not required. The requested modifications are as follows:

• Williams School Road

- Remove future east-west Major Thoroughfare extension of said road located at the intersection of Whitetail Crossing.
- Extend Major Thoroughfare classification north of Whitetail Crossing and beyond future extension of Oberrender Road.
- Adjust alignment of Williams School Road across SH36 and align at FM 361 with the future alignment of Spacek Road.

A copy of the map is attached for your review. The public hearing date for acceptance of the change is being scheduled. If you should have any questions, please give me a call 281-633-7515.

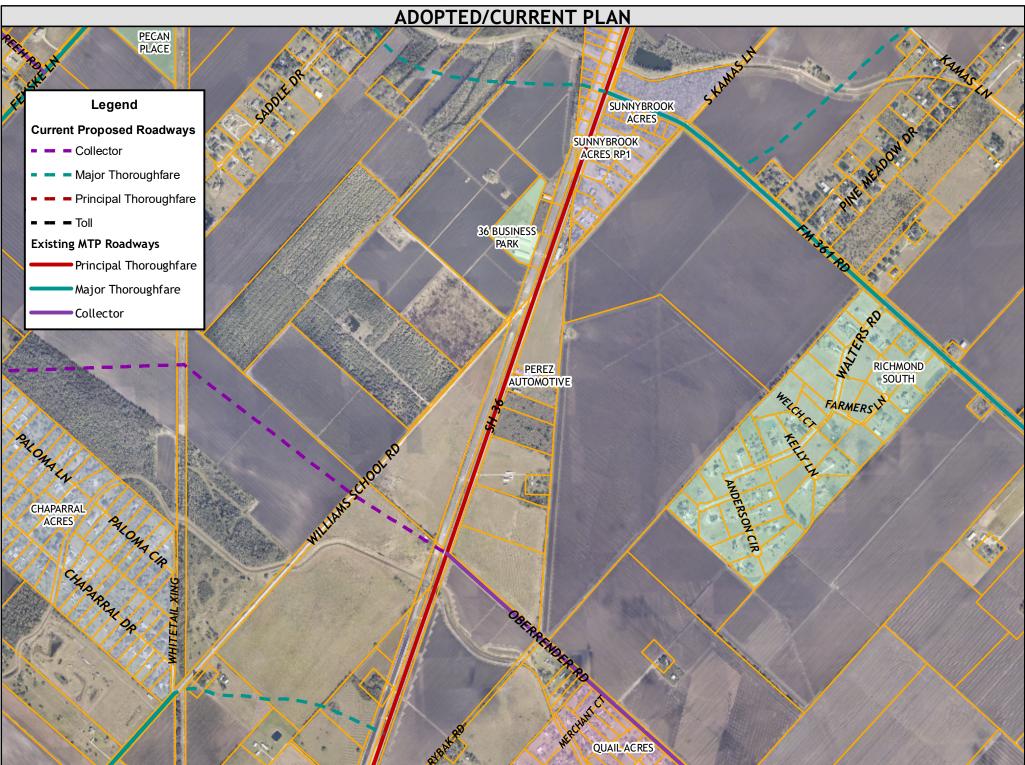
Sincerely,

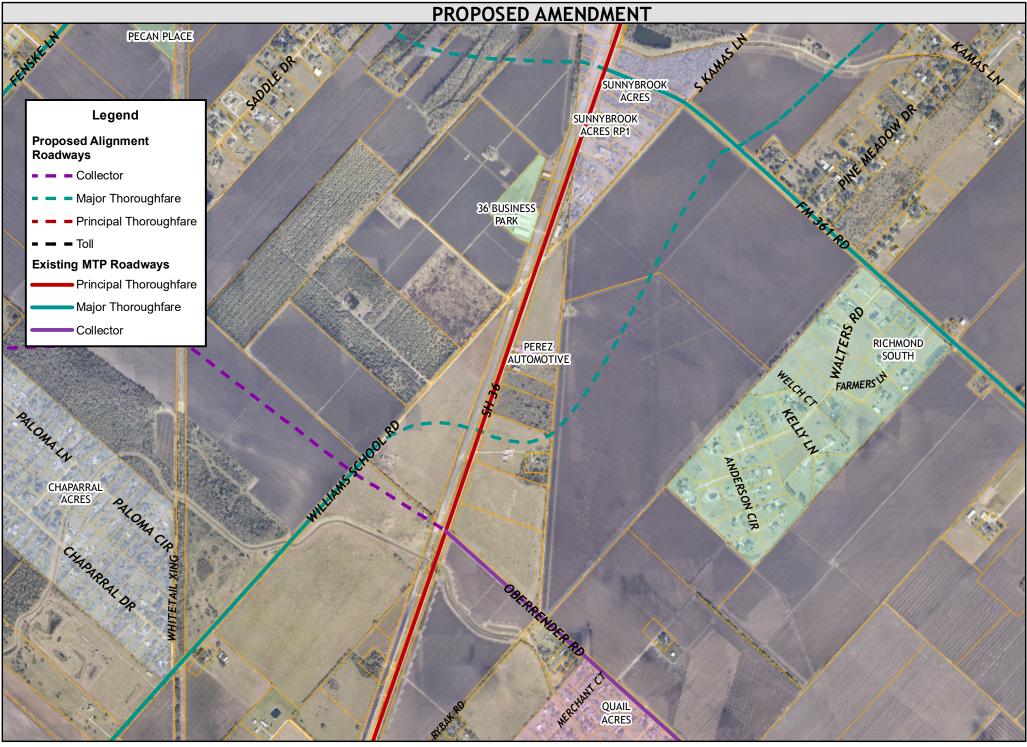
Maggie Dalton Development Services Manager


MD/cmv

cc: Commissioner Vincent M. Morales, Jr., Pct. 1 Commissioner Grady Prestage, Pct. 2 Commissioner W. A. Andy Meyers, Pct. 3 Commissioner Dexter L. McCoy, Pct. 4 Mr. J. Stacy Slawinski, P.E., County Engineer File

MTP Proposed Amendment







Major Thoroughfare Plan Proposed Amendment

This Geographic Information Systems (GIS) Data is a public resource of general information. The information contained was generated from GIS data maintained by Fort Bend County and different sources and agencies. The County of Fort Bend makes no warranty, representation, or guarantee as to the content sequence, accuracy, timelinese, or completeness of any of the spatial data or database information provided herein. The County of Fort Bend shall assume no liability for any erors; no reliving on any difficient or database information for wided, regardless of how caused; or any decision made or action taken or not taken by any person reliving on any information or data furnished within. If any errors are detected, please contact the GIS Division of Fort Bend County Engineering so they may be corrected.