

Planning • Financing • Management

September 29, 2020

Honorable KP George and Fort Bend County Commissioners Court Honorable Mark Henry and Galveston County Commissioners Court Honorable L.M. Sebesta, Jr. and Brazoria County Commissioners Court

RE: PROPOSED CDBG-MIT JOINT APPLICATION & PROJECT FOR CONSIDERATION BETWEEN FORT BEND COUNTY, GALVESTON COUNTY, AND BRAZORIA COUNTY

Dear Judge George, Judge Henry, and Judge Sebesta:

Please allow this letter, and the detail contained within, to serve as the basis for discussion of a proposed project between Fort Bend County, Galveston County, and Brazoria County for consideration in the upcoming Community Development Block Grant – Mitigation (CDBG-MIT) competition. The project consists of erosion repair of the Brazos River to protect the evacuation route of US 99 and US 59/I-69 bridges. The enclosed documents detail the project area, project scope, proposed budget, project beneficiaries, project schedule, and preliminary application score. Current estimated project costs are defined below:

<u>Activity</u>	<u>Total</u>
Construction	\$80,482,742.00
Engineering	\$12,072,411.30
Administration	\$5,321,921.00
Total	\$97,877,074.30

This project is being proposed as a multijurisdictional application between Fort Bend County, Galveston County, and Brazoria County due to the regional impact and location of project beneficiaries. The Application will be led by Fort Bend County with the support of Galveston County and Brazoria County. Fort Bend County will assume sole responsibility of the 1% match/local leverage for the proposed project, therefore Galveston County nor Brazoria County will be obligated to any financial commitment.

This material is to guide discussion about this proposed project and not intended to serve as the final authorization of the project. This information will serve as a substantially complete application and will be posted for a minimum 14-day public comment period prior to the official authorization and submission of an application.

Respectfully,

Patrick K. Wiltshire President and CEO



Memorandum

DATE: October 1, 2020

TO: Mark Vogler

> General Manager/Chief Engineer Fort Bend County Drainage District

FROM: Joseph T. Myers, P.E., CFM

SUBJECT: Erosion Repair of the Brazos River

Protection of the US 99 and US 59/I-69 Bridges

Fort Bend County Application for CDBG-MIT Funding



Huitt-Zollars Inc. Firm Registration No. F-761

Project Site & Description: Evacuation Route Protection

Due to the accelerated bank erosion on the Brazos River following significant flooding in 2015, 2016 and Hurricane Harvey in 2017, the Fort Bend County Drainage District conducted geomorphologic studies of the meander migration and bank erosion at thirty (30) selected locations along the eighty nine (89) miles of the Brazos River in Fort Bend County, Texas. These selected locations focused on government infrastructure to include roads, levees, bridges, buildings and parklands along the river. The results of these studies are most disturbing. In less than 30 years, continuing erosion of the riverbank may cause loss of human life while threatening residences, roads, levees and Hurricane Evacuation Routes on Farm to Market Roads, State Highways and Interstate bridges.

Project Brazos, a multi-jurisdictional effort to address riverbank erosion, has identified bank erosion at thirteen (13) of the most critical sites along the Brazos River in Fort Bend County. However the most critical component of the project is the protection of the SH 99 and US 59/I-69 corridors. The erosion at these two locations is threatening the bridges over the Brazos River and the safe evacuation of hundreds of thousands of residents from Galveston and Brazoria Counties during times of high winds and storm surge from hurricanes and tropical storms. The Project is a regional approach with broad support from local, state and federal stakeholders to include TxDOT, the Brazos River Authority and the USACE -Galveston District and its Engineer Research and Development Center (ERDC) in Vicksburg, Mississippi. Currently, fourteen (14) Resolutions and a Letter of Support have been received supporting Project Brazos. Over the past four years, Fort Bend County Drainage District and the City of Sugar Land have invested time and money into understanding the problem and in developing feasible solutions to address it. Project Brazos employs an environmentally friendly repair using a longitudinal stone dike along the toe of the bank with stone tiebacks constructed at around 200 feet on center to protect the upstream and downstream portions of the repair from being flanked by the erosion. This repair method was coordinated with USACE ERDC's River and Estuarine Engineering Branch. In addition, this repair method promotes revegetation and habitat development and is in accordance with USACE's "Engineering With Nature Initiative".

These projects will provide significant benefits to the safe evacuation of residents of Galveston and Brazoria Counties during hurricane and tropical storm evacuations.

Fort Bend County Application CDBG-MIT Funding Project Memorandum to Mark Vogler October 1, 2020



Beneficiary:

The beneficiaries of this project will be the hundreds of thousands of residents in Galveston and Brazoria Counties that depend on open and safe evacuation routes prior to land fall of hurricanes and tropical storms that frequent the upper Texas Gulf Coast. Based on the available census data, 271,450 residents of both Galveston and Brazoria Counties, of which 51.17% are considered Low-to-Moderate Income (LMI) persons, will benefit from the project (see attached LMISD data).

The northern boundary of the benefit area is demarked by the northern most evacuation zone associated to hurricanes and tropical storms as determined by the Houston-Galveston Area Council of Governments (HGAC) in conjunction with the Texas Department of Public Safety (DPS). These zones are determined by zip code and can be referenced by the attached HGAC Hurricane Evacuation Zip Zones map. The evacuation zip zones stop at the Fort Bend County line; thus, the primary beneficiaries are the residents to the south of this area to include Brazoria and Galveston Counties.

The eastern boundary is demarked by the drive time proximity of residents to SH 6 route out of the City of Galveston and within both Galveston and Brazoria Counties. This is one of three (3) routes available to the residents of Galveston and the only one that does not go through a heavily populated region such as the City of Houston. It is believed that most residents will take the SH 6 route (see drive-time analysis exhibit for Highway 6) during periods of mandatory evacuation. SH 6 goes directly through the Cities of Hitchcock, Santa Fe, Alvin, Manvel, the southern portion of Pearland, and other smaller cities along the way. Additionally, communities located east of SH 6, including the City of La Marque, southeastern portion of Friendswood are expected to take the SH 6 evacuation route. Based on the drive time analysis we believe all of these locations would prefer to avoid the traffic they will certainly encounter along the major evacuation route of I-45 through the City of Houston. The SH 6 route proceeds northwest to the City of Sugar Land and the intersection of US 59. From there the route goes south to SH 99 and ultimately north on SH 99 to I-10 and points west away from the harmful impacts of the oncoming hurricane or rainfall of a tropical storm.

The western boundary is demarked by the Brazos River which meanders south splitting two other major thoroughfares - Highway 36 and SH 288. It is believed that the river will act as a physical deterrent of traffic evacuation traffic during a major disaster event. This claim can be supported due to the recent disasters which have seen both hurricane landfall and tropical storm rainfall impacts (Hurricane Harvey, 2017). Communities along this western most boundary, including portions of Freeport, the Cities of Lake Jackson, Angleton, and other smaller communities, will most likely travel SH 288 northwest to the confluence of SH 6 where they will continue north east along this route eventually traveling along the US 59/I-69 route and ultimately to SH 99.

Fort Bend County Application CDBG-MIT Funding Project Memorandum to Mark Vogler October 1, 2020



Mitigation:

Along this evacuation route are the bridges of SH 99 and US 59/I-69 over the Brazos River. These bridges have already suffered some level of erosion damage from the Brazos River from past storms and natural disasters. The US 59/I-69 turnaround at the Brazos River was closed after the flood disasters of 2016 and Hurricane Harvey due to a portion of the turnaround being washed away. The Texas Department of Transportation (TxDOT) had attempted to shore up the area with a structural solution only to have that solution wash partially away during Hurricane Harvey. The Brazos River is constantly working in the bridge components and worked its way around the structure installed by the TxDOT. The Brazos River solution must be more pragmatic and address the area upstream and downstream to ensure the bridges are adequately protected. In an attempt to address this concern, TxDOT is designing new bridges but they are limited to their right-of-way and will only build longer bridges. However, the construction of longer bridges does not ensure protection of the evacuation route from future riverbank erosion.

By way of example, during Hurricane Harvey, the US 59/I-69 bridge over the San Jacinto River was compromised when the river washed out material around the footings of the interior bridge supports. This significantly impacted the population seeking safety from the storm as well as first responders and emergency personnel to respond. In an effort to avoid this tragic situation, the proposed solution to stabilize the Brazos River will ensure significant changes in the river are controlled, thus avoiding the issues experienced on US 59 over the San Jacinto River.

Should any portion of either of the US 59/I-69 or SH 99 bridges become compromised due to river bank erosion, in future incidents in which evacuations from the coast are called for, the evacuation route itself could become comprised, putting lives in danger.

Project Schedule:

Fort Bend County has properly procured the services of a Grant Administrator and Project Engineering Firm to properly execute the project. Upon the authorization to proceed, the Engineering will begin with the performance of Surveying and Geotechnical Investigations. There will be an in-depth hydrologic and hydraulic study performed to finalize the design and ensure all floodplain regulations of Fort Bend County are properly followed. Findings of these investigations and studies will be memorialized in a study document. The design phase is anticipated to take approximately 14 months. During this phase the project will be coordinated with local, state and federal partners to ensure all permits are properly obtained. Upon the permitting of the project, the bidding phase will take approximately 2 months and will follow all County, state and federal procurement requirements. Construction will take approximately 19 months to complete. The engineering firm will participate in the review of all construction related documentation.



CDBG-MIT: Budget Justification of Retail Costs (Former Table 2)

Cost Verification Controls must be in place to assure that construction costs are reasonable and consistent with market costs at the time and place of construction.


Applicant/Subrecipient:	For	t Bend County					
Site/Activity Title:	Pro	tection of Evac	uation Route - US	99 / US 59			
Eligible Activity:	Ero	sion Protection	of the Brazos Riv	ver .			
Materials/Facilities/Services		\$/Unit	Unit	Quantity	Construction	Acquisition	Total
Site Preparation	\$	5,100,000.00	LS	1	\$ 5,100,000.00	\$ -	\$ 5,100,000.00
Clearing and Grubbing	\$	6,000.00	EA	47	\$ 282,000.00	\$ -	\$ 282,000.00
Excavation	\$	36.00	CY	16222	\$ 583,992.00	\$ -	\$ 583,992.00
Stone Toe Dike	\$	250.00	EA	280000	\$70,000,000.00	\$ -	\$ 70,000,000.00
Stone Tie Backs	\$	250.00	EA	18067	\$ 4,516,750.00	\$ -	\$ 4,516,750.00
Engineering	\$	1.00	LS	12072411	\$12,072,411.30	\$ -	\$ 12,072,411.30
	\$	-		0	\$ -	\$ -	\$ -
	\$	-		0	\$ -	\$ -	\$ -
	\$	-		0	\$ -	\$ -	\$ -
	\$	-		0	\$ -	\$ -	\$ -
	\$	-		0	\$ -	\$ -	\$ -
TOTAL	\$	5,106,537.00			\$92,555,153.30	\$ -	\$ 92,555,153.30

1. Identify and explain the annual projected operation and maintenance costs associated with the proposed activities.

Annual projected operation and maintenance costs will be less than \$50,000. This cost will include annual inspections and post storm event inspections. Periodically the stone used for the erosion project will be replenished and funded through the Capital Improvement Program. No annual replenishment of the stone will be required.

2. Identify and explain any special engineering activities.

N/A

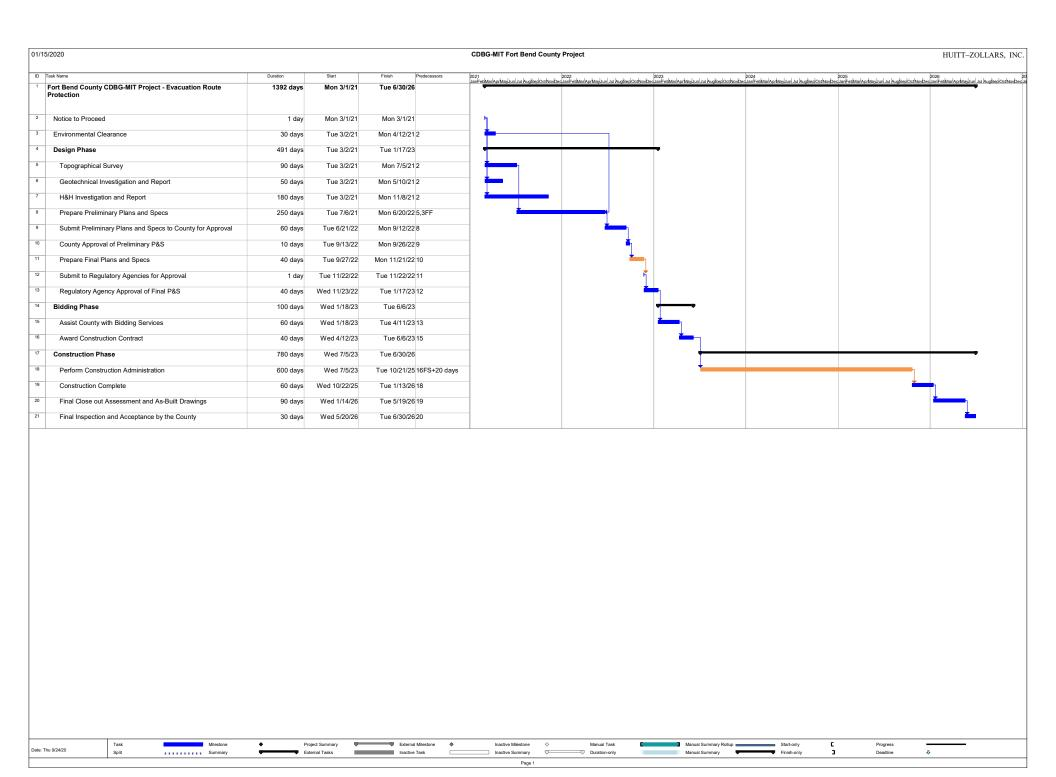


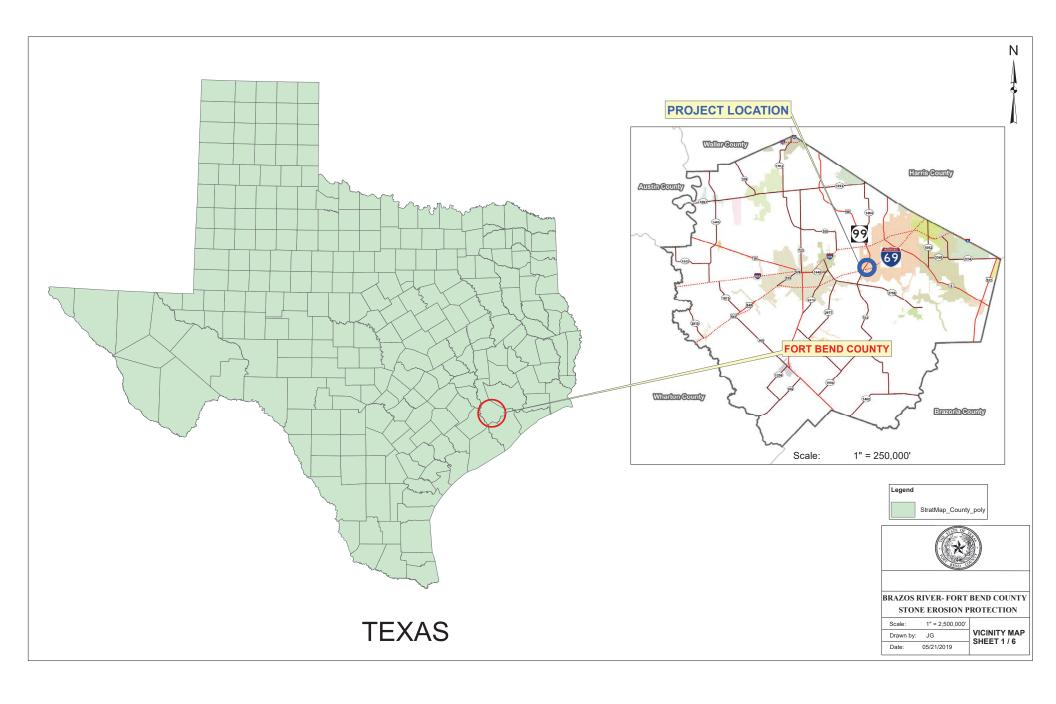
Date: 9/24/2020
Phone Number: 281-496-0066

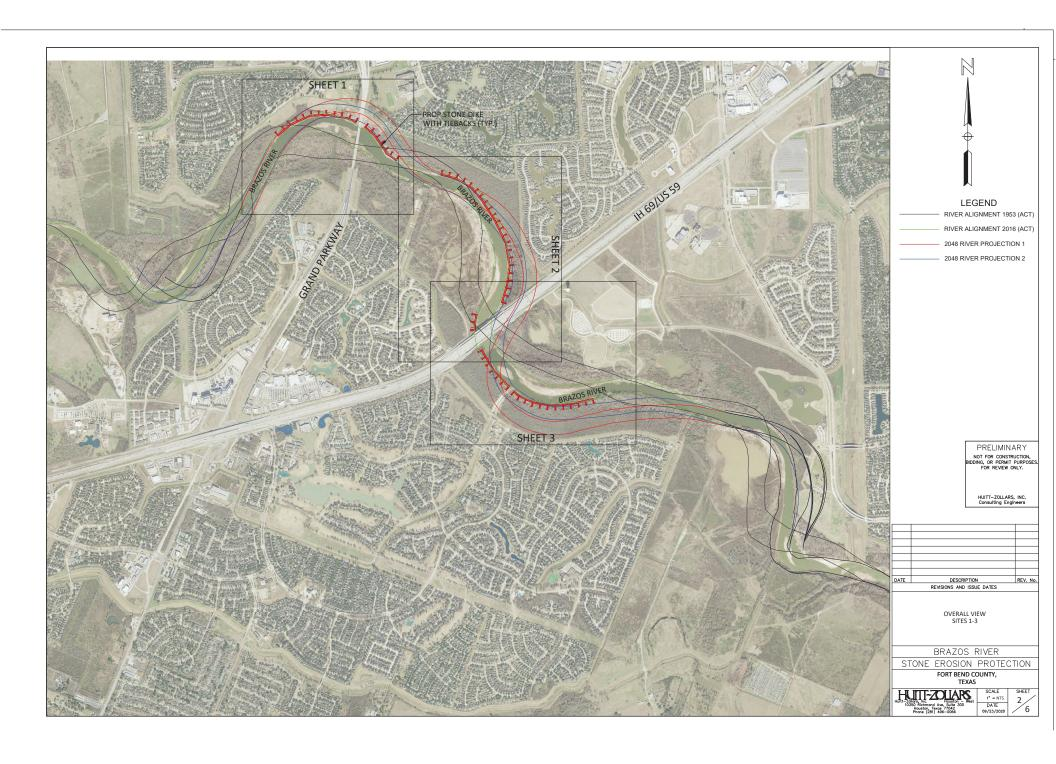
Signature of Registered Engineer/Architect Responsible For Budget Justification:

Smak T. Myon

Seal






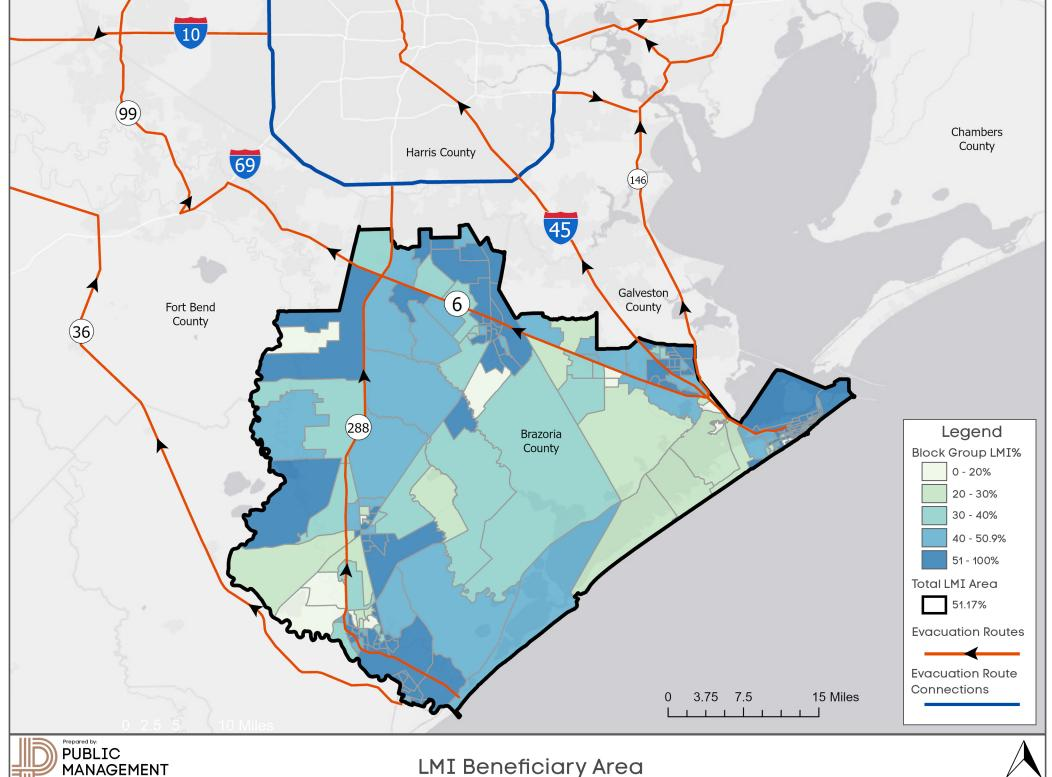


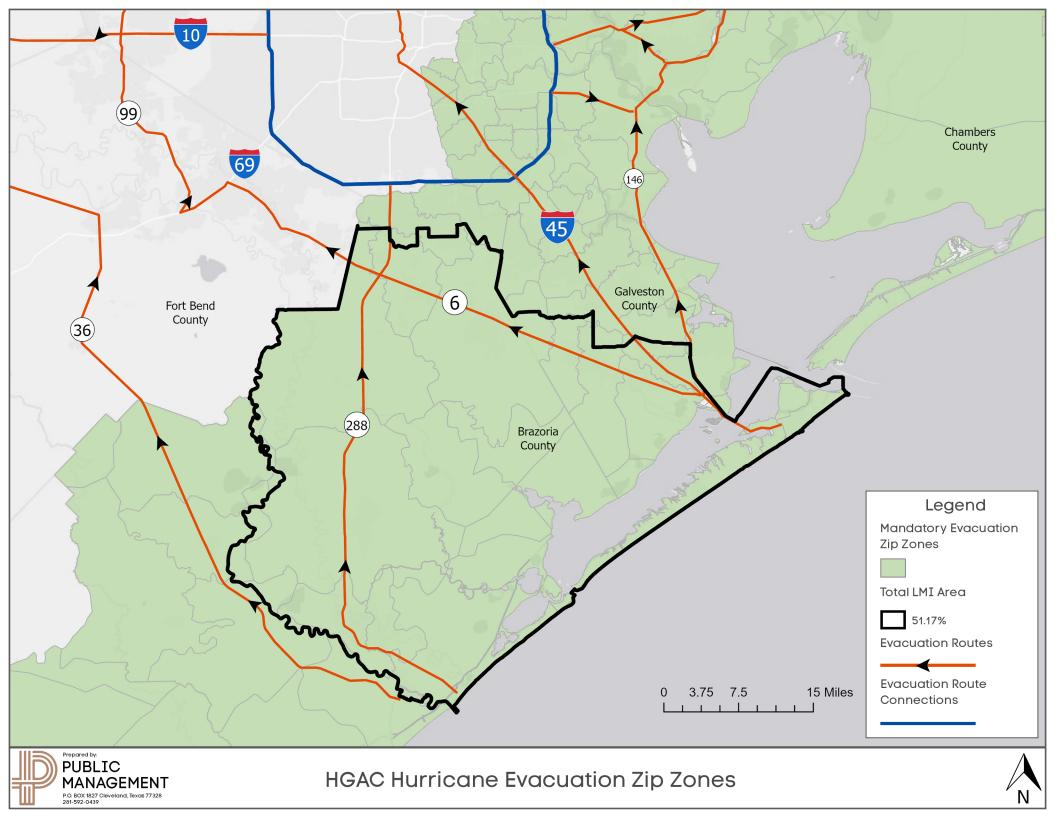


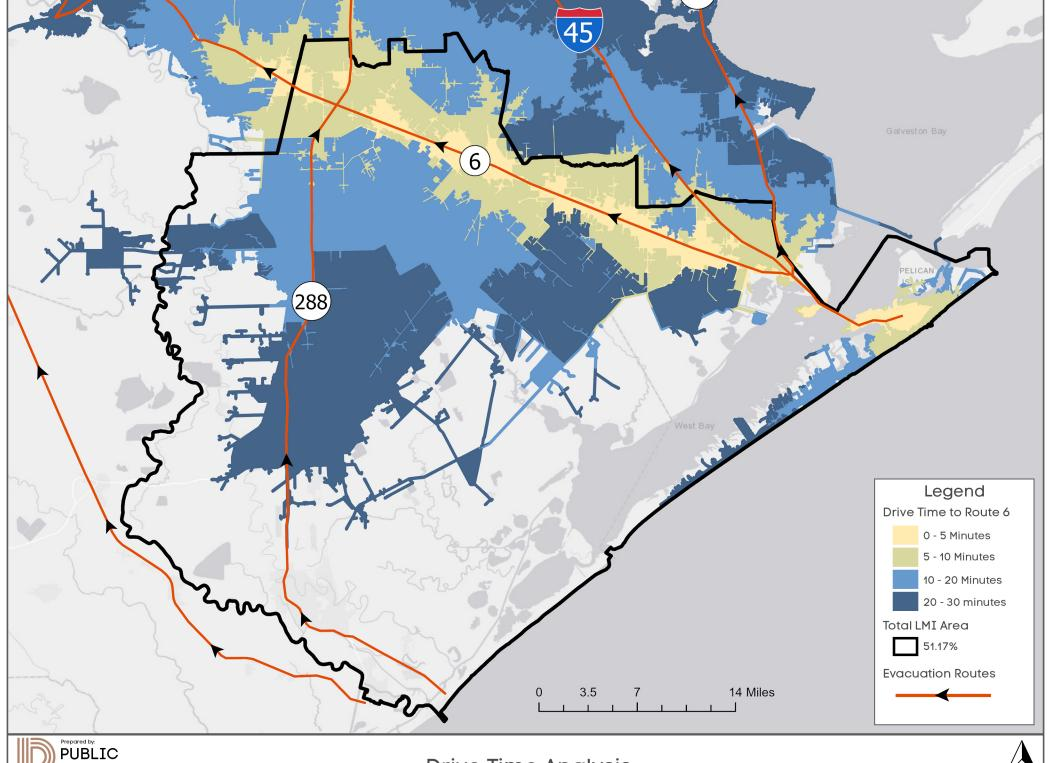




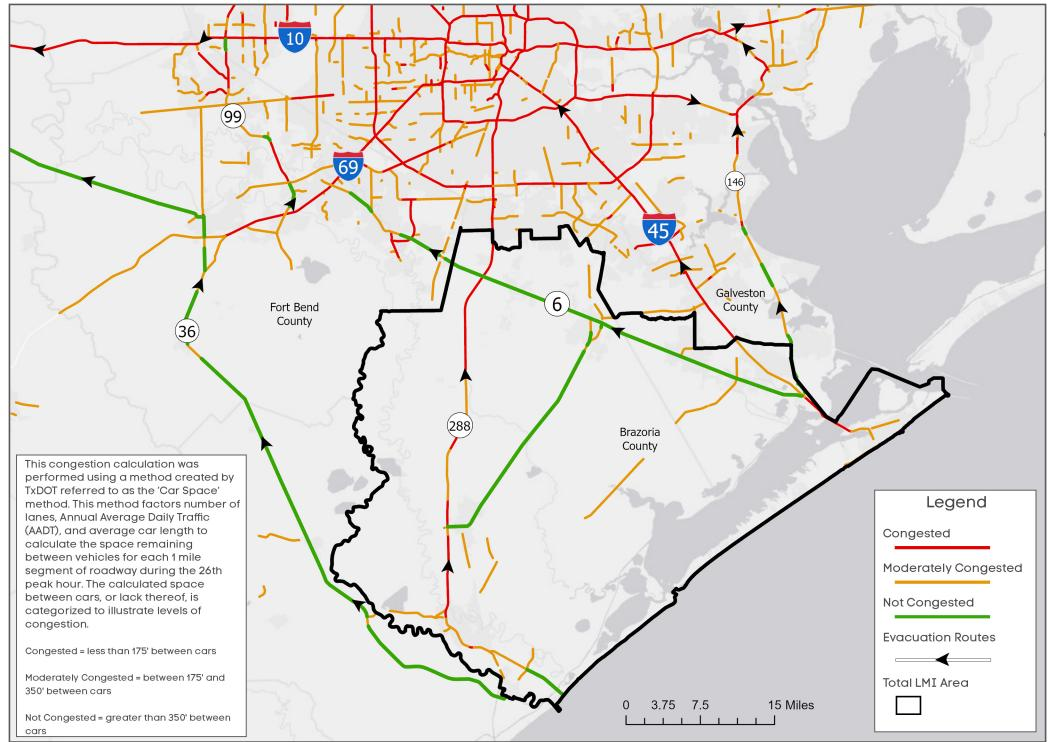














		ort Band (County Harvey Miti	aation E	Project						
GEOID	geoname	Stusab	Countyname		County	Tract	Blckgrp	Low	Lowmod	Lowmoduniv	Lowmod_pct
15000US480396607021	Block Group 1, Census Tract 6607.02, Brazoria County, Texas	TX	Brazoria County	48	39	660702	1	450	595	1340	44.40%
15000US480396607023	Block Group 3, Census Tract 6607.02, Brazoria County, Texas	TX	Brazoria County	48	39	660702	3	1305	1500	2070	72.46%
15000US480396615011	Block Group 1, Census Tract 6615.01, Brazoria County, Texas	TX	Brazoria County	48	39	661501	1	415	885	2005	44.14%
15000US480396642003	Block Group 3, Census Tract 6642, Brazoria County, Texas	TX	Brazoria County	48	39	664200	3	215	345	730	47.26%
15000US480396616011 15000US480396622001	Block Group 1, Census Tract 6616.01, Brazoria County, Texas Block Group 1, Census Tract 6622, Brazoria County, Texas	TX TX	Brazoria County Brazoria County	48 48	39 39	661601 662200	1	515 210	545 510	840 1180	64.88% 43.22%
15000US480396623002	Block Group 2, Census Tract 6623, Brazoria County, Texas	TX	Brazoria County	48	39	662300	2		1045	1430	73.08%
15000US480396634001	Block Group 1, Census Tract 6634, Brazoria County, Texas	TX	Brazoria County	48	39	663400		640	1090	2855	38.18%
15000US480396633001	Block Group 1, Census Tract 6633, Brazoria County, Texas	TX	Brazoria County	48	39	663300	1	110	210	395	53.16%
15000US480396622004	Block Group 4, Census Tract 6622, Brazoria County, Texas	TX	Brazoria County	48	39	662200	4	535	830	1675	49.55%
15000US480396615013	Block Group 3, Census Tract 6615.01, Brazoria County, Texas	TX	Brazoria County	48	39	661501	3		715	1800	39.72%
15000US480396635004	Block Group 4, Census Tract 6635, Brazoria County, Texas	TX	Brazoria County	48	39	663500	4		870	1675	51.94%
15000US480396640002	Block Group 2, Census Tract 6640, Brazoria County, Texas	TX TX	Brazoria County	48 48	39 39	664000 661602	2	425 775	695	1475 1900	47.12%
15000US480396616022 15000US480396631002	Block Group 2, Census Tract 6616.02, Brazoria County, Texas Block Group 2, Census Tract 6631, Brazoria County, Texas	TX	Brazoria County Brazoria County	48	39	663100	2	225	1115 520	1335	58.68% 38.95%
15000US480396609003	Block Group 3, Census Tract 6609, Brazoria County, Texas	TX	Brazoria County	48	39	660900	3	1485	1725	2475	69.70%
15000US480396609004	Block Group 4, Census Tract 6609, Brazoria County, Texas	TX	Brazoria County	48	39	660900	4	1100	1685	1810	93.09%
15000US480396643004	Block Group 4, Census Tract 6643, Brazoria County, Texas	TX	Brazoria County	48	39	664300	4	395	425	575	73.91%
15000US480396614004	Block Group 4, Census Tract 6614, Brazoria County, Texas	TX	Brazoria County	48	39	661400	4	400	845	1035	81.64%
15000US480396624004	Block Group 4, Census Tract 6624, Brazoria County, Texas	TX	Brazoria County	48	39	662400			285	1065	26.76%
15000US480396642001	Block Group 1, Census Tract 6642, Brazoria County, Texas	TX	Brazoria County	48	39	664200	1	315	485	710	68.31%
15000US480396614001 15000US480396638003	Block Group 1, Census Tract 6614, Brazoria County, Texas Block Group 3, Census Tract 6638, Brazoria County, Texas	TX TX	Brazoria County Brazoria County	48 48	39 39	661400 663800	3	170 660	295 795	795 1370	37.11% 58.03%
15000US480396621003	Block Group 3, Census Tract 6621, Brazoria County, Texas	TX	Brazoria County	48	39	662100	3		1365	2800	48.75%
15000US480396622003	Block Group 3, Census Tract 6622, Brazoria County, Texas	TX	Brazoria County	48	39	662200	3		825	1360	60.66%
15000US480396623001	Block Group 1, Census Tract 6623, Brazoria County, Texas	TX	Brazoria County	48	39	662300	1	75	200	1155	17.32%
15000US480396623003	Block Group 3, Census Tract 6623, Brazoria County, Texas	TX	Brazoria County	48	39	662300	3	105	380	1265	30.04%
15000US480396623004	Block Group 4, Census Tract 6623, Brazoria County, Texas	TX	Brazoria County	48	39	662300	4	540	755	1065	70.89%
15000US480396624001	Block Group 1, Census Tract 6624, Brazoria County, Texas	TX	Brazoria County	48	39	662400	1	255	645	1380	46.74%
15000US480396637001	Block Group 1, Census Tract 6637, Brazoria County, Texas	TX	Brazoria County	48	39	663700	1	845	1310	2485	52.72%
15000US480396638002	Block Group 2, Census Tract 6638, Brazoria County, Texas	TX	Brazoria County	48	39	663800	2	265 410	540	1470	36.73%
15000US480396639001 15000US480396641002	Block Group 1, Census Tract 6639, Brazoria County, Texas Block Group 2, Census Tract 6641, Brazoria County, Texas	TX TX	Brazoria County Brazoria County	48 48	39 39	663900 664100	1 2		590 785	960 785	61.46% 100.00%
15000US480396639002	Block Group 2, Census Tract 6639, Brazoria County, Texas	TX	Brazoria County	48	39	663900			750	1000	75.00%
15000US480396640001	Block Group 1, Census Tract 6640, Brazoria County, Texas	TX	Brazoria County	48	39	664000	1	755	945	1450	65.17%
15000US480396641001	Block Group 1, Census Tract 6641, Brazoria County, Texas	TX	Brazoria County	48	39	664100	1	835	975	1335	73.03%
15000US480396625002	Block Group 2, Census Tract 6625, Brazoria County, Texas	TX	Brazoria County	48	39	662500	2	300	685	910	75.27%
15000US480396641003	Block Group 3, Census Tract 6641, Brazoria County, Texas	TX	Brazoria County	48	39	664100	3		605	1045	57.89%
15000US480396624002	Block Group 2, Census Tract 6624, Brazoria County, Texas	TX	Brazoria County	48	39	662400	2	185	415	1175	35.32%
15000US480396642002	Block Group 2, Census Tract 6642, Brazoria County, Texas	TX TX	Brazoria County	48	39	664200	1	290 1620	385 1780	580 2025	66.38%
15000US480396643001 15000US480396643002	Block Group 1, Census Tract 6643, Brazoria County, Texas Block Group 2, Census Tract 6643, Brazoria County, Texas	TX	Brazoria County Brazoria County	48 48	39 39	664300 664300	2	420	565	715	87.90% 79.02%
15000US480396643003	Block Group 3, Census Tract 6643, Brazoria County, Texas	TX	Brazoria County	48	39	664300	3	720	1080	1385	77.98%
15000US480396643005	Block Group 5, Census Tract 6643, Brazoria County, Texas	TX	Brazoria County	48	39	664300	5		540	1005	53.73%
15000US480396644001	Block Group 1, Census Tract 6644, Brazoria County, Texas	TX	Brazoria County	48	39	664400	1	380	380	430	88.37%
15000US480396644006	Block Group 6, Census Tract 6644, Brazoria County, Texas	TX	Brazoria County	48	39	664400	6	180	545	1175	46.38%
	Block Group 5, Census Tract 6644, Brazoria County, Texas	TX	Brazoria County	48	39	664400			430	665	64.66%
15000US480396633002	Block Group 2, Census Tract 6633, Brazoria County, Texas	TX	Brazoria County	48	39	663300			335	570	58.77%
15000US480396615022 15000US480396617002	Block Group 2, Census Tract 6615.02, Brazoria County, Texas Block Group 2, Census Tract 6617, Brazoria County, Texas	TX TX	Brazoria County Brazoria County	48 48	39 39	661502 661700	2		725 280	1430 730	50.70% 38.36%
15000US480396641004	Block Group 4, Census Tract 6641, Brazoria County, Texas	TX	Brazoria County	48	39	664100	4		790	1305	60.54%
15000US480396637002	Block Group 2, Census Tract 6637, Brazoria County, Texas	TX	Brazoria County	48	39	663700	2	95	245	1045	23.44%
15000US480396638001	Block Group 1, Census Tract 6638, Brazoria County, Texas	тх	Brazoria County	48	39	663800	1	785	1580	2495	63.33%
15000US480396610003	Block Group 3, Census Tract 6610, Brazoria County, Texas	TX	Brazoria County	48	39	661000	3	840	2155	3615	59.61%
15000US480396612003	Block Group 3, Census Tract 6612, Brazoria County, Texas	TX	Brazoria County	48	39	661200	3	1125	1685	2300	73.26%
15000US480396613001	Block Group 1, Census Tract 6613, Brazoria County, Texas	TX	Brazoria County	48	39	661300	1	225	485	700	69.29%
15000US480396613003	Block Group 3, Census Tract 6613, Brazoria County, Texas	TX	Brazoria County	48	39	661300	3	710	965	1235	78.14%
15000US480396631001	Block Group 1, Census Tract 6631, Brazoria County, Texas	TX TX	Brazoria County	48	39	663100		185	260	1160	22.41%
15000US480396614002 15000US480396614006	Block Group 2, Census Tract 6614, Brazoria County, Texas Block Group 6, Census Tract 6614, Brazoria County, Texas	TX	Brazoria County Brazoria County	48 48	39 39	661400 661400	6		665 200	1520 660	43.75% 30.30%
15000US480396615012	Block Group 2, Census Tract 6615.01, Brazoria County, Texas	TX	Brazoria County	48	39	661501	2		900	1585	56.78%
15000US480396616012	Block Group 2, Census Tract 6616.01, Brazoria County, Texas	TX	Brazoria County	48	39	661601	2		985	1585	62.15%
15000US480396616013	Block Group 3, Census Tract 6616.01, Brazoria County, Texas	TX	Brazoria County	48	39	661601	3		295	730	40.41%
15000US480396616014	Block Group 4, Census Tract 6616.01, Brazoria County, Texas	TX	Brazoria County	48	39	661601	4		1885	3130	60.22%
15000US480396631003	Block Group 3, Census Tract 6631, Brazoria County, Texas	TX	Brazoria County	48	39	663100	3		0	145	0.00%
15000US480396631004	Block Group 4, Census Tract 6631, Brazoria County, Texas	TX	Brazoria County	48	39	663100	4	100	390	2595	15.03%
15000US480396632001	Block Group 1, Census Tract 6632, Brazoria County, Texas	TX	Brazoria County	48	39	663200	1	195	595	1330	44.74%
15000US480396632002	Block Group 2, Census Tract 6632, Brazoria County, Texas	TX TX	Brazoria County	48	39 39	663200	3	350 115	795 225	1465 2150	54.27% 10.47%
15000US480396632003 15000US480396633003	Block Group 3, Census Tract 6632, Brazoria County, Texas Block Group 3, Census Tract 6633, Brazoria County, Texas	TX	Brazoria County Brazoria County	48	39	663200 663300	3	485	680	1200	10.47%
15000US480396633003	Block Group 3, Census Tract 6617, Brazoria County, Texas	TX	Brazoria County	48	39	661700	3	245	410	620	66.13%
15000US480396619004	Block Group 4, Census Tract 6619, Brazoria County, Texas	TX	Brazoria County	48	39	661900	4		0	80	0.00%
15000US480396634002	Block Group 2, Census Tract 6634, Brazoria County, Texas	TX	Brazoria County	48	39	663400			735	860	85.47%
15000US480396634003	Block Group 3, Census Tract 6634, Brazoria County, Texas	TX	Brazoria County	48	39	663400	3		1020	1735	58.79%
15000US480396635003	Block Group 3, Census Tract 6635, Brazoria County, Texas	TX	Brazoria County	48	39	663500			305	690	44.20%
15000US480396635002	Block Group 2, Census Tract 6635, Brazoria County, Texas	TX	Brazoria County	48	39	663500	2		1175	1975	59.49%
15000US480396636001	Block Group 1, Census Tract 6636, Brazoria County, Texas	TX	Brazoria County	48	39	663600	1 2	140 160	310	1935	16.02%
15000US480396636002	Block Group 2, Census Tract 6636, Brazoria County, Texas	TX	Brazoria County	48	39	663600	2	160	235	1120	20.98%

Description												
Description Text Descrip	15000US480396636003	Block Group 3, Census Tract 6636, Brazoria County, Texas	TX	Brazoria County	48	39	663600	3	265	450	2180	20.64%
	15000US480396611001	Block Group 1, Census Tract 6611, Brazoria County, Texas	TX	Brazoria County	48	39	661100	1	690	970	1290	75.19%
INDEXISIONATION Make Transp. Teacher Teacher May 1, American Compt. May 1, May			TX	· ·			661100	2	570	1110	1990	55 78%
				-								
Description Control Mich Control Learn Enter (Learn Control Learn Cont	15000US480396612001	Block Group 1, Census Tract 6612, Brazoria County, Texas	TX	Brazoria County	48	39	661200		355	860	1310	65.65%
Description Text Miss Control Common Print Description Text	15000US480396612002	Block Group 2, Census Tract 6612, Brazoria County, Texas	TX	Brazoria County	48	39	661200	2	275	305	585	52.14%
Description Text Miss Control Common Print Description Text	15000US480396641005	Block Group 5, Census Tract 6641, Brazoria County, Texas	TX	Brazoria County	48	39	664100	5	405	530	1220	43.44%
Description County 150 1		, , , , , , , , , , , , , , , , , , , ,	-	-								
				· ·								
	15000US480396616021	Block Group 1, Census Tract 6616.02, Brazoria County, Texas	TX	Brazoria County	48	39	661602	1	115	130	985	13.20%
	15000US480396618001	Block Group 1, Census Tract 6618, Brazoria County, Texas	TX	Brazoria County	48	39	661800	1	570	1340	3065	43.72%
	15000US480396609001	Block Group 1 Census Tract 6609 Brazoria County Texas	тх	Brazoria County	48	39	660900	1	300	495	970	51.03%
		Block Group 2, Census Tract 6609, Brazoria County, Texas	-		_		660900					41.11%
	15000US480396610001	Block Group 1, Census Tract 6610, Brazoria County, Texas	TX	Brazoria County	48	39	661000	1	140	415	1145	36.24%
EXECUTION DESCRIPTION DE	15000US480396610002	Block Group 2, Census Tract 6610, Brazoria County, Texas	TX	Brazoria County	48	39	661000	2	360	535	1755	30.48%
EXECUTION DESCRIPTION DE	15000115480396602001	Block Group 1 Census Tract 6602 Brazoria County Texas	TV	Brazoria County	18	30	660200	1	1/15	505	540	02 52%
			-		_							
	15000US480396614005	Block Group 5, Census Tract 6614, Brazoria County, Texas	TX	Brazoria County	48		661400		1400	1500	2405	62.37%
1900 1900	15000US480396644004	Block Group 4, Census Tract 6644, Brazoria County, Texas	TX	Brazoria County	48	39	664400	4	800	1380	1615	85.45%
1900 1900	15000US480396619001	Block Group 1, Census Tract 6619, Brazoria County, Texas	TX	Brazoria County	48	39	661900	1	1600	3470	5270	65.84%
				· ·								
			-	-								
	15000US480396621002	Block Group 2, Census Tract 6621, Brazoria County, Texas	TX	Brazoria County	48	39	662100	2	125	325	815	39.88%
	15000US480396618002	Block Group 2, Census Tract 6618, Brazoria County, Texas	TX	Brazoria County	48	39	661800	2	700	1525	3120	48.88%
	15000US480396638004	Block Group 4. Census Tract 6638, Brazoria County, Texas	тх	Brazoria County	48	39	663800	4	480	550	715	76.92%
			-	-	-							
1,000000000000000000000000000000000000				· ·								
	15000US480396614003	Block Group 3, Census Tract 6614, Brazoria County, Texas	TX	Brazoria County	48	39	661400	3	405	515	565	91.15%
	15000US480396624003	Block Group 3, Census Tract 6624, Brazoria County, Texas	TX	Brazoria County	48	39	662400	3	415	605	1895	31.93%
150000548000756000000000000000000000000000000000			тх	· ·	48	30	661300	2	วยก	550	725	70.06%
					_							
1900/05/48/1975/2009 1806.0 (1900 L. C. FORMS Tract 6 Feb. Paragrafa County, Town ST		ыск эгоир 3, census rract 6640, Brazoria County, Texas		brazoria County	_							
1,000000489000000000000000000000000000000	15000US480396634004	Block Group 4, Census Tract 6634, Brazoria County, Texas	TX	Brazoria County	48	39	663400	4	535	925	2040	45.34%
1,000000489000000000000000000000000000000	15000US480396644003	Block Group 3, Census Tract 6644, Brazoria County, Texas	TX	Brazoria County	48	39	664400	3	405	700	730	95.89%
SOUDLASSINITATION Back Grown p. Lorenza Transfer College, Press Y. Brazonia Country, 1 (2014) 36 545.05 34.04 37.5 34.04 37.5 34.04 37.5 34.04 37.5 34.04 37.5 34.04 37.5 34.04 37.5 34.04 37.5 34.04 37.5 34.04 37.5 34.04 37.5 34.04 37.5 34.04 37.5 34.04 37.5 34.04 37.5 34.04 37.5 37.0 34.04 37.5 37.5 37.0 34.04 37.5 3			-	-								
			-	-								
Section Sect	15000US480396625001	Block Group 1, Census Tract 6625, Brazoria County, Texas	TX	Brazoria County	48	39	662500	1	145	365	1515	24.09%
1900US-9881998619732012 1005 Group 1, Cerean Tract 6915, Bearons Country, Teas 1	15000US480396606021	Block Group 1, Census Tract 6606.02, Brazoria County, Texas	TX	Brazoria County	48	39	660602	1	1440	3755	11585	32.41%
1900US-9881998619732012 1005 Group 1, Cerean Tract 6915, Bearons Country, Teas 1	15000US480396622002	Block Group 2, Census Tract 6622, Brazoria County, Texas	TX	Brazoria County	48	39	662200	2	90	260	1205	21.58%
Security Computer				<u> </u>								
			-	-								
SODIUSABITO775000 Block Group 2, Census Trat 2726, Galveston Country, Teast X Salveston Country 48 167 72500 4 425 690 995 75.248 15000US48167743012 Block Group 2, Census Trat 2726, Galveston Country, Teast X Salveston Country 48 167 72500 1 415 915 510 59800 15000US481677759002 Block Group 3, Census Trat 2726, Galveston Country, Teast X Salveston Country 48 167 72500 1 85 350 710 49.200 15000US481677759000 Block Group 3, Census Trat 2726, Galveston Country, Teast X Salveston Country 48 167 72500 1 85 350 710 49.200 15000US481677759000 Block Group 3, Census Trat 2726, Galveston Country, Teast X Salveston Country 48 167 72500 2 800 455 590 72.378 15000US48167759000 Block Group 3, Census Trat 2726, Galveston Country, Teast X Salveston Country 48 167 72500 2 800 455 590 72.378 15000US48167759000 Block Group 3, Census Trat 2726, Galveston Country, Teast X Salveston Country 48 167 72500 2 90 105 813 12.888 15000US48167759000 Block Group 3, Census Trat 2726, Galveston Country, Teast X Salveston Country 48 167 72500 2 90 105 813 12.888 15000US48167759000 Block Group 3, Census Trat 2726, Galveston Country, Teast X Salveston Country 48 167 72500 3 300 625 1375 45.555 45.5500	15000US480396619002	Block Group 2, Census Tract 6619, Brazoria County, Texas	TX	Brazoria County	48	39	661900	2	360	840	2330	36.05%
S000USB8167725000 George D., Cemsus Tract 7216, Galveston Country, Fess X Galveston Country 88 157 722800 2 660 950 1480 5000USB8167725000 George D., Cemsus Tract 7216, Galveston Country, Fess X Galveston Country 88 157 724800 1 85 30	15000US481677235012	Block Group 2, Census Tract 7235.01, Galveston County, Texas	TX	Galveston County	48	167	723501	2	60	90	640	14.06%
S000USB8167725000 George D., Cemsus Tract 7216, Galveston Country, Fess X Galveston Country 88 157 722800 2 660 950 1480 5000USB8167725000 George D., Cemsus Tract 7216, Galveston Country, Fess X Galveston Country 88 157 724800 1 85 30	15000US481677256004	Block Group 4. Census Tract 7256. Galveston County, Texas	тх	Galveston County	48	167	725600	4	425	690	905	76.24%
2000US48167724002 Block Group 2, Census Tard 2756, deheston County, Teas				-	-							
				· ·								
	15000US481677241012	Block Group 2, Census Tract 7241.01, Galveston County, Texas	TX	Galveston County	48	167	724101	2	255	305	510	59.80%
	15000US481677253001	Block Group 1, Census Tract 7253, Galveston County, Texas	TX	Galveston County	48	167	725300	1	415	915	1495	61.20%
			TX	Galveston County	48	167	725400	1	85	350	710	49 30%
15000U5841677255001 Bock Group 2, Census Tract 7255, Galveston County, Teas 1				<u> </u>								
15000U5816177255002 30ck Group 2, Census Tract 7256, Galveston County, Texas TX Calveston County 48 167 725500 2 50 105 815 12.88 15000U581677257002 30ck Group 2, Census Tract 7256, Galveston County, Texas TX Calveston County 48 167 725000 3 320 625 1375 45.85 15000U581677257003 30ck Group 2, Census Tract 7256, Galveston County, Texas TX Calveston County 48 167 725000 3 125 395 1670 23.65 15000U581677257003 30ck Group 3, Census Tract 7256, Galveston County, Texas TX Calveston County 48 167 725000 1 190 275 355 77.460 15000U581677253002 30ck Group 2, Census Tract 7256, Galveston County, Texas TX Calveston County 48 167 725000 1 190 275 355 77.460 15000U581677253002 30ck Group 2, Census Tract 7255, Galveston County, Texas TX Calveston County 48 167 725000 1 190 275 355 77.460 15000U581677253002 30ck Group 2, Census Tract 7255, Galveston County, Texas TX Calveston County 48 167 725000 1 190 275 355 77.460 15000U581677253002 30ck Group 2, Census Tract 7255, Galveston County, Texas TX Calveston County 48 167 725000 1 190 275 355 77.460 15000U581677253002 30ck Group 3, Census Tract 7255, Galveston County, Texas TX Calveston County 48 167 725000 2 315 425 545 77.880 15000U581677253002 30ck Group 3, Census Tract 7255, Galveston County, Texas TX Calveston County 48 167 725000 2 315 425 545 77.880 15000U581677253002 30ck Group 3, Census Tract 7256, Galveston County, Texas TX Calveston County 48 167 725000 2 315 425 545 77.880 15000U581677253002 30ck Group 3, Census Tract 7256, Galveston County, Texas TX Calveston County 48 167 725000 2 300 255 47	1500005481677254002	Block Group 2, Census Tract 7254, Galveston County, Texas	-	-	_							
	15000US481677255001	Block Group 1, Census Tract 7255, Galveston County, Texas	TX	Galveston County	48	167	725500	1	35	45	300	15.00%
	15000US481677255002	Block Group 2, Census Tract 7255, Galveston County, Texas	TX	Galveston County	48	167	725500	2	50	105	815	12.88%
	15000US481677256003	Block Group 3 Census Tract 7256 Galveston County Texas	тх	Galveston County	48	167	725600	3	320	625	1375	45 45%
			-	· · · · · · · · · · · · · · · · · · ·								
15000U5481677256001 Block Group J., Census Tract 7256, Galveston County, Texas TX Galveston County 48 167 725500 1 190 275 355 77.669 15000U5481677253002 Block Group J., Census Tract 7256, Galveston County, Texas TX Galveston County 48 167 725500 2 385 495 970 51.053 15000U5481677251002 Block Group J., Census Tract 7256, Galveston County, Texas TX Galveston County 48 167 725000 2 315 425 545 77.989 15000U5481677251003 Block Group J., Census Tract 7251, Galveston County, Texas TX Galveston County 48 167 725000 2 315 425 545 77.989 15000U5481677251003 Block Group J., Census Tract 7252, Galveston County, Texas TX Galveston County 48 167 725000 3 100 285 475 60.009 15000U5481677242003 Block Group J., Census Tract 7252, Galveston County, Texas TX Galveston County 48 167 725000 3 510 810 420 57.049 15000U5481677242003 Block Group J., Census Tract 7254, Galveston County, Texas TX Galveston County 48 167 725000 3 510 810 420 57.049 15000U5481677234003 Block Group J., Census Tract 7254, Galveston County, Texas TX Galveston County 48 167 725000 2 235 505 1225 4125 15000U5481677234004 Block Group J., Census Tract 7236, Galveston County, Texas TX Galveston County 48 167 725000 2 235 505 1220 47.929 15000U5481677234004 Block Group J., Census Tract 7236, Galveston County, Texas TX Galveston County 48 167 725000 2 230 250	1500005481677257002	Block Group 2, Census Tract 7257, Galveston County, Texas		Gaiveston County			725700					35.65%
15000U548167725002 Block Group 1, Census Tract 7253, Galveston County, Texas TX Galveston County 48 167 725800 2 385 495 970 51.038 15000U548167725002 Block Group 1, Census Tract 7248, Galveston County, Texas TX Galveston County 48 167 725800 1 270 435 875 43.11 15000U548167725002 Block Group 2, Census Tract 7251, Galveston County, Texas TX Galveston County 48 167 725800 2 315 425 545 77.988 15000U548167725003 Block Group 3, Census Tract 7251, Galveston County, Texas TX Galveston County 48 167 725900 3 205 255 540 47.228 15000U548167725003 Block Group 3, Census Tract 7251, Galveston County, Texas TX Galveston County 48 167 72500 3 205 255 540 47.228 15000U548167725003 Block Group 3, Census Tract 7254, Galveston County, Texas TX Galveston County 48 167 72500 3 510 810 1420 57.049 15000U5481677230002 Block Group 2, Census Tract 7234, Galveston County, Texas TX Galveston County 48 167 72500 2 235 505 1225 41.228 15000U5481677230002 Block Group 2, Census Tract 7234, Galveston County, Texas TX Galveston County 48 167 723600 2 235 505 1225 41.228 15000U5481677230002 Block Group 2, Census Tract 7234, Galveston County, Texas TX Galveston County 48 167 723600 2 235 505 1225 41.228 15000U54816772530002 Block Group 2, Census Tract 7234, Galveston County, Texas TX Galveston County 48 167 723600 2 240 475 1085 2575 42.148 15000U5481677250002 Block Group 2, Census Tract 7234, Galveston County, Texas TX Galveston County 48 167 723800 2 70 115 875 13.149 15000U5481677250002 Block Group 2, Census Tract 7236, Galveston County, Texas TX Galveston County 48 167 723800 2 40 475	15000US481677236003	Block Group 3, Census Tract 7236, Galveston County, Texas	TX	Galveston County	48	167	723600	3	125	395	1670	23.65%
15000U5481677249001 Block Group 1, Census Tract 7248, Galveston County, Texas TX Galveston County 48 167 724800 1 270 435 875 49.218 15000U5481677251002 Block Group 2, Census Tract 7251, Galveston County, Texas TX Galveston County 48 167 725100 2 315 425 545 77.958 15000U5481677252001 Block Group 3, Census Tract 7252, Galveston County, Texas TX Galveston County 48 167 72500 1 100 285 475 60.009 15000U5481677252001 Block Group 3, Census Tract 7242, Galveston County, Texas TX Galveston County 48 167 72500 3 205 475 60.009 15000U548167722003 Block Group 3, Census Tract 7243, Galveston County, Texas TX Galveston County 48 167 72500 3 510 810 1420 57.049 15000U548167723002 Block Group 2, Census Tract 7234, Galveston County, Texas TX Galveston County 48 167 723400 2 235 505 1225 41.229 15000U548167723000 Block Group 2, Census Tract 7234, Galveston County, Texas TX Galveston County 48 167 723400 2 235 505 1225 41.229 15000U548167723000 Block Group 2, Census Tract 7234, Galveston County, Texas TX Galveston County 48 167 723400 2 235 505 1225 41.229 15000U548167723000 Block Group 2, Census Tract 7234, Galveston County, Texas TX Galveston County 48 167 723400 2 350 575 1200 47.929 15000U548167723000 Block Group 2, Census Tract 7234, Galveston County, Texas TX Galveston County 48 167 723800 1 475 1085 2575 42.149 15000U548167723000 Block Group 2, Census Tract 7234, Galveston County, Texas TX Galveston County 48 167 723800 1 475 1085 2575 42.149 15000U5481677250000 Block Group 2, Census Tract 7234, Galveston County, Texas TX Galveston County 48 167 723800 2 240 385 530 72.649 15000U5481677250000 Block Group 2, Census Tract 7234, Galveston County, Texas TX Galveston County 48 167 723600 2 240 385 530 245 425 425 4	15000US481677256001	Block Group 1, Census Tract 7256, Galveston County, Texas	TX	Galveston County	48	167	725600	1	190	275	355	77.46%
15000U5481677249001 Block Group 1, Census Tract 7248, Galveston County, Texas TX Galveston County 48 167 724800 1 270 435 875 49.218 15000U5481677251002 Block Group 2, Census Tract 7251, Galveston County, Texas TX Galveston County 48 167 725100 2 315 425 545 77.958 15000U5481677252001 Block Group 3, Census Tract 7252, Galveston County, Texas TX Galveston County 48 167 72500 1 100 285 475 60.009 15000U5481677252001 Block Group 3, Census Tract 7242, Galveston County, Texas TX Galveston County 48 167 72500 3 205 475 60.009 15000U548167722003 Block Group 3, Census Tract 7243, Galveston County, Texas TX Galveston County 48 167 72500 3 510 810 1420 57.049 15000U548167723002 Block Group 2, Census Tract 7234, Galveston County, Texas TX Galveston County 48 167 723400 2 235 505 1225 41.229 15000U548167723000 Block Group 2, Census Tract 7234, Galveston County, Texas TX Galveston County 48 167 723400 2 235 505 1225 41.229 15000U548167723000 Block Group 2, Census Tract 7234, Galveston County, Texas TX Galveston County 48 167 723400 2 235 505 1225 41.229 15000U548167723000 Block Group 2, Census Tract 7234, Galveston County, Texas TX Galveston County 48 167 723400 2 350 575 1200 47.929 15000U548167723000 Block Group 2, Census Tract 7234, Galveston County, Texas TX Galveston County 48 167 723800 1 475 1085 2575 42.149 15000U548167723000 Block Group 2, Census Tract 7234, Galveston County, Texas TX Galveston County 48 167 723800 1 475 1085 2575 42.149 15000U5481677250000 Block Group 2, Census Tract 7234, Galveston County, Texas TX Galveston County 48 167 723800 2 240 385 530 72.649 15000U5481677250000 Block Group 2, Census Tract 7234, Galveston County, Texas TX Galveston County 48 167 723600 2 240 385 530 245 425 425 4	15000US481677253002	Block Group 2 Census Tract 7253 Galveston County Texas	тх	Galveston County	48	167	725300	2	385	495	970	51.03%
15000U5481677251002 Block Group 2, Census Tract 7251, Galveston County, Texas TX Galveston County 48 167 725100 2 315 425 545 77.98% 15000U5481677252003 Block Group 3, Census Tract 7252, Galveston County, Texas TX Galveston County 48 167 725100 3 205 225 540 47.22% 15000U5481677252003 Block Group 1, Census Tract 7252, Galveston County, Texas TX Galveston County 48 167 725200 3 510 810 1420 57.04% 15000U5481677234003 Block Group 2, Census Tract 7234, Galveston County, Texas TX Galveston County 48 167 723400 3 510 810 1420 57.04% 15000U5481677234002 Block Group 2, Census Tract 7234, Galveston County, Texas TX Galveston County 48 167 723400 2 235 505 1225 41.22% 15000U5481677233001 Block Group 2, Census Tract 7234, Galveston County, Texas TX Galveston County 48 167 725400 4 280 470 670 70.15% 15000U5481677233001 Block Group 2, Census Tract 7234, Galveston County, Texas TX Galveston County 48 167 725400 4 280 470 670 70.15% 15000U5481677238002 Block Group 2, Census Tract 7234, Galveston County, Texas TX Galveston County 48 167 725400 4 280 470 670 70.15% 15000U5481677238002 Block Group 2, Census Tract 7234, Galveston County, Texas TX Galveston County 48 167 725400 4 280 470 670 70.15% 15000U5481677238002 Block Group 2, Census Tract 7234, Galveston County, Texas TX Galveston County 48 167 725400 4 280 470 670 70.15% 15000U5481677240003 Block Group 2, Census Tract 7234, Galveston County, Texas TX Galveston County 48 167 725400 4 280 4 2					_							
15000U5481677251001 8lock Group 3, Census Tract 7251, Galveston County, Texas TX Galveston County	1500005481677248001	Block Group 1, Census Tract 7248, Galveston County, Texas			_							
15000U5481677252001 Block Group 1, Census Tract 7252, Galveston County, Texas TX Galveston County 48 167 725200 1 100 285 475 60.00h	15000US481677251002	Block Group 2, Census Tract 7251, Galveston County, Texas	TX	Galveston County	48	167	725100	2	315	425	545	77.98%
15000U5481677252001 Block Group 1, Census Tract 7252, Galveston County, Texas TX Galveston County 48 167 725200 1 100 285 475 60.009 15000U5481677242003 Block Group 2, Census Tract 7242, Galveston County, Texas TX Galveston County 48 167 724200 3 510 810 1420 57.049 15000U5481677234002 Block Group 2, Census Tract 7234, Galveston County, Texas TX Galveston County 48 167 723400 2 235 505 1225 41.259 15000U5481677234001 Block Group 4, Census Tract 7234, Galveston County, Texas TX Galveston County 48 167 723500 2 350 575 1200 47.928 15000U5481677234001 Block Group 4, Census Tract 7234, Galveston County, Texas TX Galveston County 48 167 723500 4 280 470 670 77.159 15000U5481677238001 Block Group 4, Census Tract 7234, Galveston County, Texas TX Galveston County 48 167 723500 4 280 470 670 77.159 15000U5481677238001 Block Group 2, Census Tract 7234, Galveston County, Texas TX Galveston County 48 167 723500 2 70 115 875 13.149 15000U5481677258002 Block Group 2, Census Tract 7250, Galveston County, Texas TX Galveston County 48 167 725000 2 40 145 495 29.299 15000U548167724000 Block Group 2, Census Tract 7250, Galveston County, Texas TX Galveston County 48 167 725000 2 240 385 530 72.649 15000U548167724001 Block Group 3, Census Tract 7244, Galveston County, Texas TX Galveston County 48 167 724000 3 315 350 425 82.259 15000U548167724001 Block Group 3, Census Tract 7244, Galveston County, Texas TX Galveston County 48 167 724000 4 440 515 700 73.579 15000U548167724001 Block Group 3, Census Tract 7245, Galveston County, Texas TX Galveston County 48 167 724000 4 40 515 700 73.579 15000U548167724001 Block Group 3, Census Tract 7245, Galveston County, Texas TX Galveston County 48 167 724000 1 375 440 535 505 500 53.05	15000US481677251003	Block Group 3, Census Tract 7251, Galveston County, Texas	TX	Galveston County	48	167	725100	3	205	255	540	47.22%
15000U5481677242003 Block Group 3, Census Tract 7242, Galveston County, Texas TX Galveston County 48 167 724200 3 510 810 1420 57.0498 15000U5481677234002 Block Group 2, Census Tract 7234, Galveston County, Texas TX Galveston County 48 167 723400 2 235 505 1225 41.229 15000U5481677234002 Block Group 2, Census Tract 7236, Galveston County, Texas TX Galveston County 48 167 723400 2 235 505 1225 41.229 15000U5481677234001 Block Group 4, Census Tract 7236, Galveston County, Texas TX Galveston County 48 167 725400 4 280 470 670 70.159 15000U5481677234001 Block Group 4, Census Tract 7233, Galveston County, Texas TX Galveston County 48 167 725400 4 280 470 670 70.159 15000U5481677234002 Block Group 4, Census Tract 7236, Galveston County, Texas TX Galveston County 48 167 725400 4 280 470 670 70.159 15000U5481677234001 Block Group 2, Census Tract 7236, Galveston County, Texas TX Galveston County 48 167 725400 4 280 470 670 70.159 15000U5481677250002 Block Group 2, Census Tract 7236, Galveston County, Texas TX Galveston County 48 167 725400 2 40 145 495 29.299 15000U5481677244001 Block Group 3, Census Tract 7246, Galveston County, Texas TX Galveston County 48 167 725400 2 240 385 530 72.649 15000U5481677244001 Block Group 4, Census Tract 7246, Galveston County, Texas TX Galveston County 48 167 725400 2 240 385 530 72.579 15000U5481677245001 Block Group 4, Census Tract 7246, Galveston County, Texas TX Galveston County 48 167 724400 3 315 350 425 82.359 15000U5481677245001 Block Group 1, Census Tract 7246, Galveston County, Texas TX Galveston County 48 167 724500 1 355 505 870 58.059 15000U5481677245001 Block Group 1, Census Tract 7246, Galveston County, Texas TX Galveston County 48 167 724500 1 370 465 600 77.559			TV	Galveston County	18	167	725200	1	100	295	175	60.00%
15000US481677234002 Block Group 2, Census Tract 7234, Galveston County, Texas TX Galveston County 48 167 723400 2 235 505 1225 41.229 15000US481677236002 Block Group 2, Census Tract 7236, Galveston County, Texas TX Galveston County 48 167 723600 2 350 575 1200 47.929 15000US481677234001 Block Group 1, Census Tract 7236, Galveston County, Texas TX Galveston County 48 167 723400 4 280 470 670 670 70.158 15000US481677234002 Block Group 2, Census Tract 7233, Galveston County, Texas TX Galveston County 48 167 723400 2 70 115 875 1204 1475 1085 2575 42.149 15000US481677236002 Block Group 2, Census Tract 7263, Galveston County, Texas TX Galveston County 48 167 723400 2 70 115 875 13.149 15000US481677250002 Block Group 2, Census Tract 7263, Galveston County, Texas TX Galveston County 48 167 723600 2 40 145 495 29.299 15000US481677240003 Block Group 2, Census Tract 7264, Galveston County, Texas TX Galveston County 48 167 725000 2 240 385 530 72.649 15000US481677244004 Block Group 3, Census Tract 7246, Galveston County, Texas TX Galveston County 48 167 725400 3 315 350 425 82.359 15000US481677244001 Block Group 1, Census Tract 7245, Galveston County, Texas TX Galveston County 48 167 724500 1 355 505 870 58.059 15000US481677244001 Block Group 1, Census Tract 7246, Galveston County, Texas TX Galveston County 48 167 724500 1 355 505 870 58.059 15000US481677244001 Block Group 1, Census Tract 7246, Galveston County, Texas TX Galveston County 48 167 724500 1 355 505 870 58.059 15000US481677244001 Block Group 1, Census Tract 7246, Galveston County, Texas TX Galveston County 48 167 724500 1 315 440 515 700 70.059 15000US481677244001 Block Group 1, Census Tract 7246, Galveston County, Texas TX Galveston County 48 167 7245												
15000US481677236002 Block Group 2, Census Tract 7236, Galveston County, Texas TX Galveston County 48 167 723600 2 350 575 1200 47.92% 15000US481677236004 Block Group 4, Census Tract 7233, Galveston County, Texas TX Galveston County 48 167 723600 1 475 1085 2575 42.14% 15000US481677238002 Block Group 1, Census Tract 7233, Galveston County, Texas TX Galveston County 48 167 723800 1 475 1085 2575 42.14% 15000US481677238002 Block Group 2, Census Tract 7238, Galveston County, Texas TX Galveston County 48 167 723800 2 70 1115 875 13.14% 15000US481677236002 Block Group 2, Census Tract 7236, Galveston County, Texas TX Galveston County 48 167 725600 2 40 145 495 22.29% 15000US481677244003 Block Group 3, Census Tract 7250, Galveston County, Texas TX Galveston County 48 167 725600 2 240 385 530 72.64% 15000US481677244003 Block Group 3, Census Tract 7244, Galveston County, Texas TX Galveston County 48 167 725600 2 240 385 530 72.64% 15000US481677245001 Block Group 4, Census Tract 7244, Galveston County, Texas TX Galveston County 48 167 725400 3 315 350 425 82.35% 15000US481677245001 Block Group 1, Census Tract 7244, Galveston County, Texas TX Galveston County 48 167 724400 4 440 515 700 73.57% 15000US481677245001 Block Group 1, Census Tract 7247, Galveston County, Texas TX Galveston County 48 167 724400 1 175 220 220 100.00% 15000US481677249001 Block Group 1, Census Tract 7247, Galveston County, Texas TX Galveston County 48 167 724400 1 315 440 535 82.24% 15000US481677249001 Block Group 1, Census Tract 7249, Galveston County, Texas TX Galveston County 48 167 724900 1 315 440 535 82.24% 15000US481677249001 Block Group 1, Census Tract 7249, Galveston County, Texas TX Galveston County 48 167 724900 1 315 440 550 600 9					_							
15000U5481677234004 8lock Group 4, Census Tract 7254, Galveston County, Texas TX Galveston County 48 167 725400 4 280 470 670 70.159 15000U5481677233001 8lock Group 1, Census Tract 7233, Galveston County, Texas TX Galveston County 48 167 723300 1 475 1085 2575 42.149 15000U5481677238002 8lock Group 2, Census Tract 7238, Galveston County, Texas TX Galveston County 48 167 723800 2 70 115 875 13.149 15000U5481677250002 8lock Group 2, Census Tract 7250, Galveston County, Texas TX Galveston County 48 167 725000 2 240 385 530 72.649 15000U5481677250002 8lock Group 3, Census Tract 7244, Galveston County, Texas TX Galveston County 48 167 725000 2 240 385 530 72.649 15000U5481677244004 8lock Group 4, Census Tract 7244, Galveston County, Texas TX Galveston County 48 167 725000 2 240 385 530 72.649 15000U5481677244004 8lock Group 4, Census Tract 7244, Galveston County, Texas TX Galveston County 48 167 724400 3 315 350 425 82.359 15000U5481677245001 8lock Group 4, Census Tract 7245, Galveston County, Texas TX Galveston County 48 167 724500 1 355 505 870 58.059 15000U5481677245001 8lock Group 1, Census Tract 7246, Galveston County, Texas TX Galveston County 48 167 724500 1 355 505 870 58.059 15000U5481677245001 8lock Group 1, Census Tract 7247, Galveston County, Texas TX Galveston County 48 167 724500 1 315 440 535 600 39.339 15000U5481677249001 8lock Group 2, Census Tract 7249, Galveston County, Texas TX Galveston County 48 167 724500 1 315 440 535 600 39.339 15000U5481677249001 8lock Group 2, Census Tract 7249, Galveston County, Texas TX Galveston County 48 167 724500 1 315 440 535 500 50000U5481677259001 8lock Group 2, Census Tract 7249, Galveston County, Texas TX Galveston County 48 167 724500 1 370 465 600 77	15000US481677234002	Block Group 2, Census Tract 7234, Galveston County, Texas	TX	Galveston County	48	167	723400	2	235	505	1225	41.22%
15000U5481677234004 8lock Group 4, Census Tract 7254, Galveston County, Texas TX Galveston County 48 167 725400 4 280 470 670 70.159 15000U5481677233001 8lock Group 1, Census Tract 7233, Galveston County, Texas TX Galveston County 48 167 723300 1 475 1085 2575 42.149 15000U5481677238002 8lock Group 2, Census Tract 7238, Galveston County, Texas TX Galveston County 48 167 723800 2 70 115 875 13.149 15000U5481677250002 8lock Group 2, Census Tract 7250, Galveston County, Texas TX Galveston County 48 167 725000 2 240 385 530 72.649 15000U5481677250002 8lock Group 3, Census Tract 7244, Galveston County, Texas TX Galveston County 48 167 725000 2 240 385 530 72.649 15000U5481677244004 8lock Group 4, Census Tract 7244, Galveston County, Texas TX Galveston County 48 167 725000 2 240 385 530 72.649 15000U5481677244004 8lock Group 4, Census Tract 7244, Galveston County, Texas TX Galveston County 48 167 724400 3 315 350 425 82.359 15000U5481677245001 8lock Group 4, Census Tract 7245, Galveston County, Texas TX Galveston County 48 167 724500 1 355 505 870 58.059 15000U5481677245001 8lock Group 1, Census Tract 7246, Galveston County, Texas TX Galveston County 48 167 724500 1 355 505 870 58.059 15000U5481677245001 8lock Group 1, Census Tract 7247, Galveston County, Texas TX Galveston County 48 167 724500 1 315 440 535 600 39.339 15000U5481677249001 8lock Group 2, Census Tract 7249, Galveston County, Texas TX Galveston County 48 167 724500 1 315 440 535 600 39.339 15000U5481677249001 8lock Group 2, Census Tract 7249, Galveston County, Texas TX Galveston County 48 167 724500 1 315 440 535 500 50000U5481677259001 8lock Group 2, Census Tract 7249, Galveston County, Texas TX Galveston County 48 167 724500 1 370 465 600 77			TX	Galveston County	48	167	723600	2	350	575	1200	47.92%
15000US481677238001 Block Group 1, Census Tract 7233, Galveston County, Texas TX Galveston County 48 167 723300 1 475 1085 2575 42.149 15000US481677238002 Block Group 2, Census Tract 7260, Galveston County, Texas TX Galveston County 48 167 723800 2 70 115 875 13.149 15000US481677250002 Block Group 2, Census Tract 7260, Galveston County, Texas TX Galveston County 48 167 725000 2 40 145 495 29.299 15000US481677250002 Block Group 2, Census Tract 7260, Galveston County, Texas TX Galveston County 48 167 725000 2 240 385 530 72.649 15000US481677244003 Block Group 3, Census Tract 7244, Galveston County, Texas TX Galveston County 48 167 724400 3 315 350 425 82.359 15000US481677244004 Block Group 4, Census Tract 7244, Galveston County, Texas TX Galveston County 48 167 724400 4 440 515 700 73.579 15000US481677244001 Block Group 1, Census Tract 7246, Galveston County, Texas TX Galveston County 48 167 724500 1 355 505 5870 58.059 15000US481677244001 Block Group 1, Census Tract 7246, Galveston County, Texas TX Galveston County 48 167 724600 1 175 220 220 100.009 15000US481677249001 Block Group 1, Census Tract 7246, Galveston County, Texas TX Galveston County 48 167 724600 1 175 220 220 100.009 15000US481677249001 Block Group 1, Census Tract 7246, Galveston County, Texas TX Galveston County 48 167 724600 1 175 220 220 100.009 15000US481677249001 Block Group 2, Census Tract 7246, Galveston County, Texas TX Galveston County 48 167 724600 1 315 440 535 82.249 15000US481677249001 Block Group 3, Census Tract 7246, Galveston County, Texas TX Galveston County 48 167 724600 1 370 465 600 93.339 15000US481677249001 Block Group 3, Census Tract 7246, Galveston County, Texas TX Galveston County 48 167 724600 1 370 370 370 370 37												
15000U5481677249002 Block Group 2, Census Tract 7238, Galveston County, Texas TX Galveston County 48 167 723800 2 70 115 875 13.149 15000U5481677250002 Block Group 2, Census Tract 7250, Galveston County, Texas TX Galveston County 48 167 725000 2 240 348 530 72.649 15000U5481677244003 Block Group 2, Census Tract 7250, Galveston County, Texas TX Galveston County 48 167 725000 2 240 385 530 72.649 15000U5481677244003 Block Group 3, Census Tract 7244, Galveston County, Texas TX Galveston County 48 167 725000 2 240 385 530 72.649 15000U5481677244004 Block Group 4, Census Tract 7244, Galveston County, Texas TX Galveston County 48 167 724400 4 440 515 700 73.579 15000U5481677244001 Block Group 1, Census Tract 7246, Galveston County, Texas TX Galveston County 48 167 724500 1 355 505 870 58.059 15000U5481677245001 Block Group 1, Census Tract 7246, Galveston County, Texas TX Galveston County 48 167 724500 1 175 220 220 100.009 15000U5481677249001 Block Group 1, Census Tract 7246, Galveston County, Texas TX Galveston County 48 167 724500 1 175 220 220 100.009 15000U5481677249002 Block Group 2, Census Tract 7246, Galveston County, Texas TX Galveston County 48 167 724500 1 315 440 535 82.249 15000U5481677249002 Block Group 2, Census Tract 7249, Galveston County, Texas TX Galveston County 48 167 724500 1 370 465 600 77.509 15000U5481677249003 Block Group 2, Census Tract 7249, Galveston County, Texas TX Galveston County 48 167 724500 1 370 465 600 77.509 15000U5481677249003 Block Group 3, Census Tract 7249, Galveston County, Texas TX Galveston County 48 167 724500 1 370 465 600 77.509 15000U5481677249003 Block Group 3, Census Tract 7249, Galveston County, Texas TX Galveston County 48 167 724500 1 390 500 845 59.179 15			-									
15000U5481677250002 Block Group 2, Census Tract 7260, Galveston County, Texas TX Galveston County 48 167 726000 2 40 145 495 29.29% 15000U5481677250002 Block Group 3, Census Tract 7250, Galveston County, Texas TX Galveston County 48 167 725000 2 240 385 530 72.64% 15000U5481677244003 Block Group 3, Census Tract 7244, Galveston County, Texas TX Galveston County 48 167 724400 3 315 350 425 82.35% 15000U5481677244004 Block Group 4, Census Tract 7244, Galveston County, Texas TX Galveston County 48 167 724400 4 440 515 700 73.57% 15000U5481677245001 Block Group 1, Census Tract 7245, Galveston County, Texas TX Galveston County 48 167 724500 1 355 505 870 58.05% 15000U5481677247001 Block Group 1, Census Tract 7247, Galveston County, Texas TX Galveston County 48 167 724700 1 315 440 535 82.24% 15000U5481677248002 Block Group 2, Census Tract 7247, Galveston County, Texas TX Galveston County 48 167 724700 1 315 440 535 82.24% 15000U5481677248002 Block Group 2, Census Tract 7249, Galveston County, Texas TX Galveston County 48 167 724800 2 410 560 600 93.33% 15000U5481677249002 Block Group 2, Census Tract 7249, Galveston County, Texas TX Galveston County 48 167 724800 2 410 560 600 93.33% 15000U5481677249002 Block Group 2, Census Tract 7249, Galveston County, Texas TX Galveston County 48 167 724900 2 220 400 775 51.61% 15000U5481677249003 Block Group 3, Census Tract 7249, Galveston County, Texas TX Galveston County 48 167 724900 3 160 255 500 51.00% 15000U5481677250003 Block Group 3, Census Tract 7250, Galveston County, Texas TX Galveston County 48 167 725000 3 210 310 575 53.91% 15000U5481677250003 Block Group 3, Census Tract 7250, Galveston County, Texas TX Galveston County 48 167 725000 3 340 555 500 51.00% 1500				· ·								
15000U5481677250002 15000U5481677244003 15000U5481677244003 15000U5481677244003 15000U5481677244004 15000U5481677245001 15000U5481677250003 15000U5481677250003 15000U5481677250001 15000U5481677227001 15000U5481677227001 15000U5481677227000 15000U5481677227000 15000U5481677227000	15000US481677238002	Block Group 2, Census Tract 7238, Galveston County, Texas	TX	Galveston County	48	167	723800	2	70	115	875	13.14%
15000U5481677250002 15000U5481677244003 15000U5481677244003 15000U5481677244003 15000U5481677244004 15000U5481677245001 15000U5481677250003 15000U5481677250003 15000U5481677250001 15000U5481677227001 15000U5481677227001 15000U5481677227000 15000U5481677227000 15000U5481677227000	15000US481677260002	Block Group 2, Census Tract 7260, Galveston County, Texas	TX	Galveston County	48	167	726000	2	40	145	495	29.29%
15000U5481677244003 Block Group 3, Census Tract 7244, Galveston County, Texas TX Galveston County 48 167 724400 4 440 515 700 73.57% 15000U5481677244001 Block Group 4, Census Tract 7245, Galveston County, Texas TX Galveston County 48 167 724400 1 355 505 870 58.05% 15000U5481677245001 Block Group 1, Census Tract 7245, Galveston County, Texas TX Galveston County 48 167 724500 1 355 505 870 58.05% 15000U5481677245001 Block Group 1, Census Tract 7246, Galveston County, Texas TX Galveston County 48 167 724500 1 1 355 505 870 58.05% 15000U5481677245001 Block Group 1, Census Tract 7247, Galveston County, Texas TX Galveston County 48 167 724500 1 1 315 440 535 82.24% 15000U5481677249002 Block Group 2, Census Tract 7247, Galveston County, Texas TX Galveston County 48 167 724800 2 410 560 600 93.33% 15000U5481677249001 Block Group 1, Census Tract 7249, Galveston County, Texas TX Galveston County 48 167 724800 2 410 560 600 93.33% 15000U5481677249002 Block Group 2, Census Tract 7249, Galveston County, Texas TX Galveston County 48 167 724900 1 370 465 600 77.50% 15000U5481677249002 Block Group 1, Census Tract 7249, Galveston County, Texas TX Galveston County 48 167 724900 1 370 465 600 77.50% 15000U5481677249003 Block Group 2, Census Tract 7249, Galveston County, Texas TX Galveston County 48 167 724900 2 220 400 775 51.61% 15000U5481677250001 Block Group 1, Census Tract 7250, Galveston County, Texas TX Galveston County 48 167 725000 1 390 500 845 59.17% 15000U5481677250003 Block Group 1, Census Tract 7250, Galveston County, Texas TX Galveston County 48 167 725000 1 390 500 845 59.17% 15000U5481677227001 Block Group 1, Census Tract 7227, Galveston County, Texas TX Galveston County 48 167 725000 1 155 340 595 57.14% 15000U5481677227001 Block Group 1, Census Tract 7227, Galveston County, Texas TX Galveston County 48 167 725000 1 155 340 595 57.14% 15000U5481677227001 Block Group 2, Census Tract 7227, Galveston County, Texas TX Galveston County 48 167 722700 1 805 880 1230 71.54% 15000U5481677227001 Block Group 3, Census Trac				· ·								
15000U5481677244004 Block Group 4, Census Tract 7244, Galveston County, Texas TX Galveston County 48 167 724400 4 440 515 700 73.57% 15000U5481677245001 Block Group 1, Census Tract 7245, Galveston County, Texas TX Galveston County 48 167 724500 1 355 505 870 58.05% 15000U5481677247001 Block Group 1, Census Tract 7246, Galveston County, Texas TX Galveston County 48 167 724600 1 175 220 220 100.00% 15000U5481677247001 Block Group 1, Census Tract 7247, Galveston County, Texas TX Galveston County 48 167 724700 1 315 440 535 82.24% 15000U5481677248002 Block Group 2, Census Tract 7249, Galveston County, Texas TX Galveston County 48 167 724800 2 410 560 600 93.33% 15000U5481677249001 Block Group 1, Census Tract 7249, Galveston County, Texas TX Galveston County 48 167 724900 1 370 465 600 77.50% 15000U5481677249002 Block Group 2, Census Tract 7249, Galveston County, Texas TX Galveston County 48 167 724900 1 370 465 600 77.50% 15000U5481677249003 Block Group 3, Census Tract 7249, Galveston County, Texas TX Galveston County 48 167 724900 2 220 400 775 16.161% 15000U5481677250001 Block Group 3, Census Tract 7249, Galveston County, Texas TX Galveston County 48 167 724900 3 160 255 500 51.00% 15000U5481677250003 Block Group 3, Census Tract 7250, Galveston County, Texas TX Galveston County 48 167 725000 1 390 500 845 59.17% 15000U5481677250003 Block Group 1, Census Tract 7250, Galveston County, Texas TX Galveston County 48 167 725000 1 390 500 845 59.17% 15000U5481677250003 Block Group 3, Census Tract 7227, Galveston County, Texas TX Galveston County 48 167 725000 1 155 340 595 57.14% 15000U5481677227001 Block Group 3, Census Tract 7227, Galveston County, Texas TX Galveston County 48 167 72500 1 155 340 595 57.14% 15000U5481677227001 Block Group 3, Census Tract 7227, Galveston County, Texas TX Galveston County 48 167 722700 1 805 880 1230 71.54% 15000U5481677227001 Block Group 3, Census Tract 7227, Galveston County, Texas TX Galveston County 48 167 722700 1 805 880 1230 71.54% 15000U5481677227001 Block Group 3, Census Tract			-									
15000US481677245001 Block Group 1, Census Tract 7245, Galveston County, Texas TX Galveston County 48 167 724500 1 355 505 870 58.05% 15000US481677246001 Block Group 1, Census Tract 7246, Galveston County, Texas TX Galveston County 48 167 724600 1 175 220 220 100.00% 15000US481677247001 Block Group 1, Census Tract 7247, Galveston County, Texas TX Galveston County 48 167 724700 1 315 440 535 82.24% 15000US481677249001 Block Group 2, Census Tract 7249, Galveston County, Texas TX Galveston County 48 167 724800 2 410 560 600 93.33% 15000US481677249001 Block Group 2, Census Tract 7249, Galveston County, Texas TX Galveston County 48 167 724900 1 370 465 600 77.50% 15000US481677249003 Block Group 2, Census Tract 7249, Galveston County, Texas TX Galveston County 48 167 724900 2 220 400 775 51.61% 15000US481677249003 Block Group 3, Census Tract 7249, Galveston County, Texas TX Galveston County 48 167 724900 3 160 255 500 51.00% 15000US481677250001 Block Group 3, Census Tract 7250, Galveston County, Texas TX Galveston County 48 167 725000 1 390 500 845 59.17% 15000US481677250003 Block Group 3, Census Tract 7250, Galveston County, Texas TX Galveston County 48 167 725000 1 390 500 845 59.17% 15000US481677250003 Block Group 3, Census Tract 7250, Galveston County, Texas TX Galveston County 48 167 725000 1 390 500 845 59.17% 15000US481677227001 Block Group 1, Census Tract 7250, Galveston County, Texas TX Galveston County 48 167 725000 1 155 340 595 57.14% 15000US481677227001 Block Group 1, Census Tract 7227, Galveston County, Texas TX Galveston County 48 167 722700 1 805 880 1230 71.54% 15000US481677227004 Block Group 2, Census Tract 7227, Galveston County, Texas TX Galveston County 48 167 722700 1 805 880 1230 71.54% 15000US481677227004 Block Group 3, Census Tract 7227, Galveston County, Texas TX Galveston County 48 167 722700 2 310 360 490 73.47% 15000US481677227004 Block Group 4, Census Tract 7227, Galveston County, Texas TX Galveston County 48 167 722700 1 330 365 695 1835 37.87% 15000US481677227004 Block Group 4, Census T			-									
15000US481677246001 Block Group 1, Census Tract 7246, Galveston County, Texas TX Galveston County 48 167 724600 1 175 220 220 100.00% 15000US481677247001 Block Group 1, Census Tract 7247, Galveston County, Texas TX Galveston County 48 167 724700 1 315 440 535 82.24% 15000US481677248002 Block Group 2, Census Tract 7248, Galveston County, Texas TX Galveston County 48 167 724800 2 410 560 600 93.33% 15000US481677249001 Block Group 1, Census Tract 7249, Galveston County, Texas TX Galveston County 48 167 724900 1 370 465 600 77.50% 15000US481677249002 Block Group 2, Census Tract 7249, Galveston County, Texas TX Galveston County 48 167 724900 2 220 400 775 51.61% 15000US481677249003 Block Group 3, Census Tract 7249, Galveston County, Texas TX Galveston County 48 167 724900 3 160 255 500 51.00% 15000US481677250001 Block Group 1, Census Tract 7250, Galveston County, Texas TX Galveston County 48 167 725000 1 390 500 845 59.17% 15000US481677250003 Block Group 3, Census Tract 7250, Galveston County, Texas TX Galveston County 48 167 725000 1 390 500 845 59.17% 15000US481677250001 Block Group 1, Census Tract 7250, Galveston County, Texas TX Galveston County 48 167 725000 1 390 500 845 59.17% 15000US481677251001 Block Group 1, Census Tract 7251, Galveston County, Texas TX Galveston County 48 167 725000 1 155 340 595 57.14% 15000US481677227001 Block Group 1, Census Tract 7227, Galveston County, Texas TX Galveston County 48 167 722700 1 805 880 1230 71.54% 15000US481677227001 Block Group 3, Census Tract 7227, Galveston County, Texas TX Galveston County 48 167 722700 1 805 880 1230 71.54% 15000US481677227002 Block Group 2, Census Tract 7227, Galveston County, Texas TX Galveston County 48 167 722700 1 805 880 1230 71.54% 15000US481677227002 Block Group 3, Census Tract 7227, Galveston County, Texas TX Galveston County 48 167 722700 2 310 360 490 73.47% 15000US481677227004 Block Group 4, Census Tract 7227, Galveston County, Texas TX Galveston County 48 167 722700 4 345 695 1835 37.87% 15000US481677227004 Block Group 3, Census Trac	15000US481677244004	Block Group 4, Census Tract 7244, Galveston County, Texas	TX	Galveston County	48	167	724400	4	440	515	700	73.57%
15000US481677246001 Block Group 1, Census Tract 7246, Galveston County, Texas TX Galveston County 48 167 724600 1 175 220 220 100.00% 15000US481677247001 Block Group 1, Census Tract 7247, Galveston County, Texas TX Galveston County 48 167 724700 1 315 440 535 82.24% 15000US481677248002 Block Group 2, Census Tract 7248, Galveston County, Texas TX Galveston County 48 167 724800 2 410 560 600 93.33% 15000US481677249001 Block Group 1, Census Tract 7249, Galveston County, Texas TX Galveston County 48 167 724900 1 370 465 600 77.50% 15000US481677249002 Block Group 2, Census Tract 7249, Galveston County, Texas TX Galveston County 48 167 724900 2 220 400 775 51.61% 15000US481677249003 Block Group 3, Census Tract 7249, Galveston County, Texas TX Galveston County 48 167 724900 3 160 255 500 51.00% 15000US481677250001 Block Group 1, Census Tract 7250, Galveston County, Texas TX Galveston County 48 167 725000 1 390 500 845 59.17% 15000US481677250003 Block Group 3, Census Tract 7250, Galveston County, Texas TX Galveston County 48 167 725000 1 390 500 845 59.17% 15000US481677250001 Block Group 1, Census Tract 7250, Galveston County, Texas TX Galveston County 48 167 725000 1 390 500 845 59.17% 15000US481677251001 Block Group 1, Census Tract 7251, Galveston County, Texas TX Galveston County 48 167 725000 1 155 340 595 57.14% 15000US481677227001 Block Group 1, Census Tract 7227, Galveston County, Texas TX Galveston County 48 167 722700 1 805 880 1230 71.54% 15000US481677227001 Block Group 3, Census Tract 7227, Galveston County, Texas TX Galveston County 48 167 722700 1 805 880 1230 71.54% 15000US481677227002 Block Group 2, Census Tract 7227, Galveston County, Texas TX Galveston County 48 167 722700 1 805 880 1230 71.54% 15000US481677227002 Block Group 3, Census Tract 7227, Galveston County, Texas TX Galveston County 48 167 722700 2 310 360 490 73.47% 15000US481677227004 Block Group 4, Census Tract 7227, Galveston County, Texas TX Galveston County 48 167 722700 4 345 695 1835 37.87% 15000US481677227004 Block Group 3, Census Trac	15000US481677245001	Block Group 1, Census Tract 7245, Galveston County, Texas	TX	Galveston County	48	167	724500	1	355	505	870	58.05%
15000US481677247001 Block Group 1, Census Tract 7247, Galveston County, Texas TX Galveston County 48 167 724700 1 315 440 535 82.24% 15000US481677248002 Block Group 2, Census Tract 7248, Galveston County, Texas TX Galveston County 48 167 724800 2 410 560 600 93.33% 15000US481677249001 Block Group 1, Census Tract 7249, Galveston County, Texas TX Galveston County 48 167 724900 1 370 465 600 77.50% 15000US481677249002 Block Group 2, Census Tract 7249, Galveston County, Texas TX Galveston County 48 167 724900 2 220 400 775 51.61% 15000US481677249003 Block Group 3, Census Tract 7249, Galveston County, Texas TX Galveston County 48 167 724900 3 160 255 500 51.00% 15000US481677250001 Block Group 1, Census Tract 7250, Galveston County, Texas TX Galveston County 48 167 725000 1 390 500 845 59.17% 15000US481677250003 Block Group 3, Census Tract 7250, Galveston County, Texas TX Galveston County 48 167 725000 3 210 310 575 53.91% 15000US48167725001 Block Group 1, Census Tract 7250, Galveston County, Texas TX Galveston County 48 167 725000 1 150 310 575 53.91% 15000US48167725001 Block Group 1, Census Tract 7250, Galveston County, Texas TX Galveston County 48 167 725000 1 155 340 595 57.48% 15000US481677227001 Block Group 1, Census Tract 7257, Galveston County, Texas TX Galveston County 48 167 722700 1 155 340 595 57.48% 15000US481677227001 Block Group 2, Census Tract 7227, Galveston County, Texas TX Galveston County 48 167 722700 1 805 880 1230 71.54% 15000US481677227002 Block Group 3, Census Tract 7227, Galveston County, Texas TX Galveston County 48 167 722700 2 310 360 490 73.47% 15000US481677227004 Block Group 4, Census Tract 7227, Galveston County, Texas TX Galveston County 48 167 722700 4 345 695 1835 37.87% 15000US481677227004 Block Group 4, Census Tract 7227, Galveston County, Texas TX Galveston County 48 167 722700 4 345 695 1835 37.87% 15000US481677227004 Block Group 3, Census Tract 7227, Galveston County, Texas TX Galveston County 48 167 722700 4 345 695 1835 37.87% 15000US481677227004 Block Group 3, Census Tract 7												
15000US481677248002 Block Group 2, Census Tract 7248, Galveston County, Texas TX Galveston County 48 167 724800 2 410 560 600 93.33% 15000US481677249001 Block Group 1, Census Tract 7249, Galveston County, Texas TX Galveston County 48 167 724900 1 370 465 600 77.50% 15000US481677249002 Block Group 2, Census Tract 7249, Galveston County, Texas TX Galveston County 48 167 724900 2 220 400 775 51.61% 15000US481677249003 Block Group 3, Census Tract 7249, Galveston County, Texas TX Galveston County 48 167 724900 3 160 255 500 51.00% 15000US481677250001 Block Group 1, Census Tract 7250, Galveston County, Texas TX Galveston County 48 167 725000 1 390 500 845 59.17% 15000US481677250003 Block Group 3, Census Tract 7250, Galveston County, Texas TX Galveston County 48 167 725000 3 210 310 575 53.91% 15000US481677250001 Block Group 1, Census Tract 7251, Galveston County, Texas TX Galveston County 48 167 725000 1 155 340 595 57.14% 15000US481677250001 Block Group 1, Census Tract 7251, Galveston County, Texas TX Galveston County 48 167 725000 1 155 340 595 57.14% 15000US481677227001 Block Group 1, Census Tract 7257, Galveston County, Texas TX Galveston County 48 167 722700 1 805 880 1230 71.54% 15000US481677227003 Block Group 3, Census Tract 7227, Galveston County, Texas TX Galveston County 48 167 722700 1 805 880 1230 71.54% 15000US481677227002 Block Group 2, Census Tract 7227, Galveston County, Texas TX Galveston County 48 167 722700 2 3 430 510 600 85.00% 15000US481677227004 Block Group 4, Census Tract 7227, Galveston County, Texas TX Galveston County 48 167 722700 4 345 695 1835 37.87% 15000US481677227004 Block Group 1, Census Tract 7227, Galveston County, Texas TX Galveston County 48 167 722700 4 345 695 1835 37.87% 15000US481677227004 Block Group 1, Census Tract 7227, Galveston County, Texas TX Galveston County 48 167 722700 4 345 695 1835 37.87% 15000US481677227004 Block Group 3, Census Tract 7227, Galveston County, Texas TX Galveston County 48 167 722700 4 345 695 1835 37.87% 15000US481677227004 Block Group 3, Census T					_							
15000US481677249001 Block Group 1, Census Tract 7249, Galveston County, Texas TX Galveston County 48 167 724900 1 370 465 600 77.50% 15000US481677249002 Block Group 2, Census Tract 7249, Galveston County, Texas TX Galveston County 48 167 724900 2 220 400 775 51.61% 15000US481677249003 Block Group 3, Census Tract 7249, Galveston County, Texas TX Galveston County 48 167 724900 3 160 255 500 51.00% 15000US481677250001 Block Group 1, Census Tract 7250, Galveston County, Texas TX Galveston County 48 167 725000 1 390 500 845 59.17% 15000US481677250003 Block Group 3, Census Tract 7250, Galveston County, Texas TX Galveston County 48 167 725000 3 210 310 575 53.91% 15000US481677251001 Block Group 1, Census Tract 7251, Galveston County, Texas TX Galveston County 48 167 725100 1 155 340 595 57.14% 15000US481677227003 Block Group 3, Census Tract 7227, Galveston County, Texas TX Galveston County 48 167 722700 1 805 880 1230 71.54% 15000US481677227003 Block Group 3, Census Tract 7227, Galveston County, Texas TX Galveston County 48 167 722700 1 805 880 1230 71.54% 15000US481677227003 Block Group 3, Census Tract 7227, Galveston County, Texas TX Galveston County 48 167 722700 3 3 430 510 600 85.00% 15000US481677227002 Block Group 4, Census Tract 7227, Galveston County, Texas TX Galveston County 48 167 722700 2 310 360 490 73.47% 15000US481677227004 Block Group 4, Census Tract 7227, Galveston County, Texas TX Galveston County 48 167 722700 4 345 695 1835 37.87% 15000US481677228001 Block Group 1, Census Tract 7228, Galveston County, Texas TX Galveston County 48 167 722700 4 345 695 1835 37.87% 15000US481677228001 Block Group 3, Census Tract 7228, Galveston County, Texas TX Galveston County 48 167 722700 4 345 695 1835 37.87% 15000US481677223003 Block Group 3, Census Tract 7228, Galveston County, Texas TX Galveston County 48 167 722700 4 345 695 1835 37.87% 15000US481677223003 Block Group 3, Census Tract 7228, Galveston County, Texas TX Galveston County 48 167 722700 4 345 695 1835 37.87% 15000US481677231003 Block Group 3, Census												
15000US481677249002 Block Group 2, Census Tract 7249, Galveston County, Texas TX Galveston County 48 167 724900 2 220 400 775 51.61% 15000US481677249003 Block Group 3, Census Tract 7249, Galveston County, Texas TX Galveston County 48 167 724900 3 160 255 500 51.00% 15000US481677250001 Block Group 1, Census Tract 7250, Galveston County, Texas TX Galveston County 48 167 725000 1 390 500 845 59.17% 15000US481677250003 Block Group 3, Census Tract 7250, Galveston County, Texas TX Galveston County 48 167 725000 3 210 310 575 53.91% 15000US481677251001 Block Group 1, Census Tract 7251, Galveston County, Texas TX Galveston County 48 167 725100 1 155 340 595 57.14% 15000US481677227001 Block Group 1, Census Tract 7227, Galveston County, Texas TX Galveston County 48 167 722700 1 805 880 1230 71.54% 15000US481677227003 Block Group 3, Census Tract 7227, Galveston County, Texas TX Galveston County 48 167 722700 3 430 510 600 85.00% 15000US481677227002 Block Group 2, Census Tract 7227, Galveston County, Texas TX Galveston County 48 167 722700 2 310 360 490 73.47% 15000US481677227004 Block Group 4, Census Tract 7227, Galveston County, Texas TX Galveston County 48 167 722700 4 345 695 1835 37.87% 15000US481677228001 Block Group 1, Census Tract 7228, Galveston County, Texas TX Galveston County 48 167 722700 4 345 695 1835 37.87% 15000US481677228001 Block Group 1, Census Tract 7228, Galveston County, Texas TX Galveston County 48 167 722800 1 330 385 950 40.53% 15000US481677231003 Block Group 3, Census Tract 7231, Galveston County, Texas TX Galveston County 48 167 722800 1 330 385 950 40.53% 15000US481677231003 Block Group 3, Census Tract 7231, Galveston County, Texas TX Galveston County 48 167 723100 3 340 535 755 70.86% 15000US481677231003 Block Group 3, Census Tract 7231, Galveston County, Texas TX Galveston County 48 167 723100 3 340 535 755 70.86% 15000US481677231003 Block Group 3, Census Tract 7231, Galveston County, Texas TX Galveston County 48 167 723100 3 340 535 755 70.86% 15000US481677231003 Block Group 3, Census Tract	15000US481677248002	Block Group 2, Census Tract 7248, Galveston County, Texas	TX	Galveston County	48	167	724800	2	410	560	600	93.33%
15000US481677249002 Block Group 2, Census Tract 7249, Galveston County, Texas TX Galveston County 48 167 724900 2 220 400 775 51.61% 15000US481677249003 Block Group 3, Census Tract 7249, Galveston County, Texas TX Galveston County 48 167 724900 3 160 255 500 51.00% 15000US481677250001 Block Group 1, Census Tract 7250, Galveston County, Texas TX Galveston County 48 167 725000 1 390 500 845 59.17% 15000US481677250003 Block Group 3, Census Tract 7250, Galveston County, Texas TX Galveston County 48 167 725000 3 210 310 575 53.91% 15000US481677251001 Block Group 1, Census Tract 7251, Galveston County, Texas TX Galveston County 48 167 725100 1 155 340 595 57.14% 15000US481677227001 Block Group 1, Census Tract 7227, Galveston County, Texas TX Galveston County 48 167 722700 1 805 880 1230 71.54% 15000US481677227003 Block Group 3, Census Tract 7227, Galveston County, Texas TX Galveston County 48 167 722700 3 430 510 600 85.00% 15000US481677227002 Block Group 2, Census Tract 7227, Galveston County, Texas TX Galveston County 48 167 722700 2 310 360 490 73.47% 15000US481677227004 Block Group 4, Census Tract 7227, Galveston County, Texas TX Galveston County 48 167 722700 4 345 695 1835 37.87% 15000US481677228001 Block Group 1, Census Tract 7228, Galveston County, Texas TX Galveston County 48 167 722700 4 345 695 1835 37.87% 15000US481677228001 Block Group 1, Census Tract 7228, Galveston County, Texas TX Galveston County 48 167 722800 1 330 385 950 40.53% 15000US481677231003 Block Group 3, Census Tract 7231, Galveston County, Texas TX Galveston County 48 167 722800 1 330 385 950 40.53% 15000US481677231003 Block Group 3, Census Tract 7231, Galveston County, Texas TX Galveston County 48 167 723100 3 340 535 755 70.86% 15000US481677231003 Block Group 3, Census Tract 7231, Galveston County, Texas TX Galveston County 48 167 723100 3 340 535 755 70.86% 15000US481677231003 Block Group 3, Census Tract 7231, Galveston County, Texas TX Galveston County 48 167 723100 3 340 535 755 70.86% 15000US481677231003 Block Group 3, Census Tract	15000US481677249001	Block Group 1, Census Tract 7249, Galveston County. Texas	TX	Galveston County	48	167	724900	1	370	465	600	77.50%
15000US481677249003 Block Group 3, Census Tract 7249, Galveston County, Texas TX Galveston County 48 167 724900 3 160 255 500 51.00% 15000US481677250001 Block Group 1, Census Tract 7250, Galveston County, Texas TX Galveston County 48 167 725000 1 390 500 845 59.17% 15000US481677250003 Block Group 3, Census Tract 7250, Galveston County, Texas TX Galveston County 48 167 725000 3 210 310 575 53.91% 15000US481677251001 Block Group 1, Census Tract 7251, Galveston County, Texas TX Galveston County 48 167 725100 1 155 340 595 57.14% 15000US481677227001 Block Group 1, Census Tract 7227, Galveston County, Texas TX Galveston County 48 167 722700 1 805 880 1230 71.54% 15000US481677227003 Block Group 3, Census Tract 7227, Galveston County, Texas TX Galveston County 48 167 722700 3 430 510 600 85.00% 15000US481677227002 Block Group 2, Census Tract 7227, Galveston County, Texas TX Galveston County 48 167 722700 2 310 360 490 73.47% 15000US481677227004 Block Group 4, Census Tract 7227, Galveston County, Texas TX Galveston County 48 167 722700 4 345 695 1835 37.87% 15000US481677228001 Block Group 1, Census Tract 7228, Galveston County, Texas TX Galveston County 48 167 722800 1 330 385 950 40.53% 15000US481677231003 Block Group 3, Census Tract 7231, Galveston County, Texas TX Galveston County 48 167 722800 1 330 385 950 40.53% 15000US481677231003 Block Group 3, Census Tract 7231, Galveston County, Texas TX Galveston County 48 167 722800 1 330 385 950 40.53% 15000US481677231003 Block Group 3, Census Tract 7231, Galveston County, Texas TX Galveston County 48 167 723100 3 340 535 755 70.86%												
15000US481677250001 Block Group 1, Census Tract 7250, Galveston County, Texas TX Galveston County 48 167 725000 1 390 500 845 59.17% 15000US481677250003 Block Group 3, Census Tract 7250, Galveston County, Texas TX Galveston County 48 167 725000 3 210 310 575 53.91% 15000US481677251001 Block Group 1, Census Tract 7251, Galveston County, Texas TX Galveston County 48 167 725100 1 155 340 595 57.14% 15000US481677227001 Block Group 1, Census Tract 7227, Galveston County, Texas TX Galveston County 48 167 722700 1 805 880 1230 71.54% 15000US481677227003 Block Group 3, Census Tract 7227, Galveston County, Texas TX Galveston County 48 167 722700 3 430 510 600 85.00% 15000US481677227002 Block Group 2, Census Tract 7227, Galveston County, Texas TX Galveston County 48 167 722700 2 310 360 490 73.47% 15000US481677227004 Block Group 4, Census Tract 7227, Galveston County, Texas TX Galveston County 48 167 722700 4 345 695 1835 37.87% 15000US481677228001 Block Group 1, Census Tract 7228, Galveston County, Texas TX Galveston County 48 167 722800 1 330 385 950 40.53% 15000US481677231003 Block Group 3, Census Tract 7231, Galveston County, Texas TX Galveston County 48 167 722800 1 330 385 950 40.53% 15000US481677231003 Block Group 3, Census Tract 7231, Galveston County, Texas TX Galveston County 48 167 723100 3 340 535 755 70.86%			_		_							
15000US481677250003 Block Group 3, Census Tract 7250, Galveston County, Texas TX Galveston County 48 167 725000 3 210 310 575 53.91% 15000US481677251001 Block Group 1, Census Tract 7251, Galveston County, Texas TX Galveston County 48 167 725100 1 155 340 595 57.14% 15000US481677227001 Block Group 1, Census Tract 7227, Galveston County, Texas TX Galveston County 48 167 722700 1 805 880 1230 71.54% 15000US481677227003 Block Group 3, Census Tract 7227, Galveston County, Texas TX Galveston County 48 167 722700 3 430 510 600 85.00% 15000US481677227002 Block Group 2, Census Tract 7227, Galveston County, Texas TX Galveston County 48 167 722700 2 310 360 490 73.47% 15000US481677227004 Block Group 4, Census Tract 7227, Galveston County, Texas TX Galveston County 48 167 722700 4 345 695 1835 37.87% 15000US481677228001 Block Group 1, Census Tract 7228, Galveston County, Texas TX Galveston County 48 167 722800 1 330 385 950 40.53% 15000US481677231003 Block Group 3, Census Tract 7231, Galveston County, Texas TX Galveston County 48 167 723100 3 340 535 755 70.86%	15000US481677249003	Block Group 3, Census Tract 7249, Galveston County, Texas		Galveston County								51.00%
15000US481677250003 Block Group 3, Census Tract 7250, Galveston County, Texas TX Galveston County 48 167 725000 3 210 310 575 53.91% 15000US481677251001 Block Group 1, Census Tract 7251, Galveston County, Texas TX Galveston County 48 167 725100 1 155 340 595 57.14% 15000US481677227001 Block Group 1, Census Tract 7227, Galveston County, Texas TX Galveston County 48 167 722700 1 805 880 1230 71.54% 15000US481677227003 Block Group 3, Census Tract 7227, Galveston County, Texas TX Galveston County 48 167 722700 3 430 510 600 85.00% 15000US481677227002 Block Group 2, Census Tract 7227, Galveston County, Texas TX Galveston County 48 167 722700 2 310 360 490 73.47% 15000US481677227004 Block Group 4, Census Tract 7227, Galveston County, Texas TX Galveston County 48 167 722700 4 345 695 1835 37.87% 15000US481677228001 Block Group 1, Census Tract 7228, Galveston County, Texas TX Galveston County 48 167 722800 1 330 385 950 40.53% 15000US481677231003 Block Group 3, Census Tract 7231, Galveston County, Texas TX Galveston County 48 167 723100 3 340 535 755 70.86%	15000US481677250001	Block Group 1, Census Tract 7250, Galveston County, Texas	TX	Galveston County	48	167	725000	1	390	500	845	59.17%
15000US481677251001 Block Group 1, Census Tract 7251, Galveston County, Texas TX Galveston County 48 167 725100 1 155 340 595 57.14% 15000US481677227001 Block Group 1, Census Tract 7227, Galveston County, Texas TX Galveston County 48 167 722700 1 805 880 1230 71.54% 15000US481677227003 Block Group 3, Census Tract 7227, Galveston County, Texas TX Galveston County 48 167 722700 3 430 510 600 85.00% 15000US481677227002 Block Group 2, Census Tract 7227, Galveston County, Texas TX Galveston County 48 167 722700 2 310 360 490 73.47% 15000US481677227004 Block Group 4, Census Tract 7227, Galveston County, Texas TX Galveston County 48 167 722700 4 345 695 1835 37.87% 15000US481677228001 Block Group 1, Census Tract 7228, Galveston County, Texas TX Galveston County 48 167 722800 1 330 385 950 40.53% 15000US481677231003 Block Group 3, Census Tract 7231, Galveston County, Texas TX Galveston County 48 167 723100 3 340 535 755 70.86%			тх			167				310	575	53.91%
15000US481677227001 Block Group 1, Census Tract 7227, Galveston County, Texas TX Galveston County 48 167 722700 1 805 880 1230 71.54% 15000US481677227003 Block Group 3, Census Tract 7227, Galveston County, Texas TX Galveston County 48 167 722700 3 430 510 600 85.00% 15000US481677227002 Block Group 2, Census Tract 7227, Galveston County, Texas TX Galveston County 48 167 722700 2 310 360 490 73.47% 15000US481677227004 Block Group 4, Census Tract 7227, Galveston County, Texas TX Galveston County 48 167 722700 4 345 695 1835 37.87% 15000US481677228001 Block Group 1, Census Tract 7228, Galveston County, Texas TX Galveston County 48 167 722800 1 330 385 950 40.53% 15000US481677231003 Block Group 3, Census Tract 7231, Galveston County, Texas TX Galveston County 48 167 723100 3 340 535 755 70.86%			-	· ·								
15000US481677227003 Block Group 3, Census Tract 7227, Galveston County, Texas TX Galveston County 48 167 722700 3 430 510 600 85.00% 15000US481677227002 Block Group 2, Census Tract 7227, Galveston County, Texas TX Galveston County 48 167 722700 2 310 360 490 73.47% 15000US481677227004 Block Group 4, Census Tract 7227, Galveston County, Texas TX Galveston County 48 167 722700 4 345 695 1835 37.87% 15000US481677228001 Block Group 1, Census Tract 7228, Galveston County, Texas TX Galveston County 48 167 722800 1 330 385 950 40.53% 15000US481677231003 Block Group 3, Census Tract 7231, Galveston County, Texas TX Galveston County 48 167 723100 3 340 535 755 70.86%												
15000US481677227002 Block Group 2, Census Tract 7227, Galveston County, Texas TX Galveston County 48 167 722700 2 310 360 490 73.47% 15000US481677227004 Block Group 4, Census Tract 7227, Galveston County, Texas TX Galveston County 48 167 722700 4 345 695 1835 37.87% 15000US481677228001 Block Group 1, Census Tract 7228, Galveston County, Texas TX Galveston County 48 167 722800 1 330 385 950 40.53% 15000US481677231003 Block Group 3, Census Tract 7231, Galveston County, Texas TX Galveston County 48 167 723100 3 340 535 755 70.86%	15000US481677227001	Block Group 1, Census Tract 7227, Galveston County, Texas	TX	Galveston County	48	167	722700	1	805	880	1230	71.54%
15000US481677227002 Block Group 2, Census Tract 7227, Galveston County, Texas TX Galveston County 48 167 722700 2 310 360 490 73.47% 15000US481677227004 Block Group 4, Census Tract 7227, Galveston County, Texas TX Galveston County 48 167 722700 4 345 695 1835 37.87% 15000US481677228001 Block Group 1, Census Tract 7228, Galveston County, Texas TX Galveston County 48 167 722800 1 330 385 950 40.53% 15000US481677231003 Block Group 3, Census Tract 7231, Galveston County, Texas TX Galveston County 48 167 723100 3 340 535 755 70.86%	15000US481677227003	Block Group 3, Census Tract 7227, Galveston County, Texas	TX	Galveston County	48	167	722700	3	430	510	600	85.00%
15000US481677227004 Block Group 4, Census Tract 7227, Galveston County, Texas TX Galveston County 48 167 722700 4 345 695 1835 37.87% 15000US481677228001 Block Group 1, Census Tract 7228, Galveston County, Texas TX Galveston County 48 167 722800 1 330 385 950 40.53% 15000US481677231003 Block Group 3, Census Tract 7231, Galveston County, Texas TX Galveston County 48 167 723100 3 340 535 755 70.86%												
15000US481677228001 Block Group 1, Census Tract 7228, Galveston County, Texas TX Galveston County 48 167 722800 1 330 385 950 40.53% 15000US481677231003 Block Group 3, Census Tract 7231, Galveston County, Texas TX Galveston County 48 167 723100 3 340 535 755 70.86%			-									
15000US481677231003 Block Group 3, Census Tract 7231, Galveston County, Texas TX Galveston County 48 167 723100 3 340 535 755 70.86%			-	· ·								
	15000US481677228001	Block Group 1, Census Tract 7228, Galveston County, Texas	TX	Galveston County	48	167	722800	1	330	385	950	40.53%
	15000US481677231003	Block Group 3, Census Tract 7231, Galveston County, Texas	TX	Galveston County	48	167	723100	3	340	535	755	70.86%
1350000548767/230007 IBlock Group 1, Census Tract 7230, Galveston County, Texas 11x IGAIVESTON COUNTY 1 4x1 1671 730001 11 5751 6601 11700			TX	-	48	167	723000	1	575	660	1120	58.93%
15000US481677230001 Block Group 1, Census Tract 7230, Galveston County, Texas TX Galveston County 48 167 723000 1 575 660 1120 58.93%	15000US481677230001											

1500005451177731003 Block Strong J. Crimus Treat 7232, Galveston County, Toos B. 1500005451187731003 Block Strong J. Crimus Treat 7233, Galveston County, Toos B. 1500005451187731003 Block Strong J. Crimus Treat 7233, Galveston County, Toos B. 1500005451187731003 Block Strong J. Crimus Treat 7233, Galveston County, Toos B. 1500005451187731003 Block Strong J. Crimus Treat 7233, Galveston County, Toos B. 1500005451187731003 Block Strong J. Crimus Treat 7230, Galveston County, Toos B. 1500005451187731003 Block Strong J. Crimus Treat 7230, Galveston County, Toos B. 1500005451187731003 Block Strong J. Crimus Treat 7230, Galveston County, Toos B. 1500005451187731003 Block Strong J. Crimus Treat 7230, Galveston County, Toos B. 1500005451187731003 Block Strong J. Crimus Treat 7230, Galveston County, Toos B. 1500005451187731003 Block Strong J. Crimus Treat 7230, Galveston County, Toos B. 1500005451187731003 Block Strong J. Crimus Treat 7230, Galveston County, Toos B. 1500005451187731003 Block Strong J. Crimus Treat 7230, Galveston County, Toos B. 1500005451187731003 Block Strong J. Crimus Treat 7230, Galveston County, Toos B. 1500005451187731003 Block Strong J. Crimus Treat 7230, Galveston County, Toos B. 1500005451187731003 Block Strong J. Crimus Treat 7230, Galveston County, Toos B. 1500005451187731003 Block Strong J. Crimus Treat 7230, Galveston County, Toos B. 1500005451187731003 Block Strong J. Crimus Treat 7230, Galveston County, Toos B. 1500005451187731003 Block Strong J. Crimus Treat 7230, Galveston County, Toos B. 1500005451187731003 Block Strong J. Crimus Treat 7230, Galveston County, Toos B. 1500005451187731003 Block Strong J. Crimus Treat 7230, Galveston County, Toos B. 1500005451187731003 Block Strong J. Crimus Treat 7230, Galveston County, Toos B. 1500005451187731003 Block Strong J. Crimus Treat 7230, Galveston County, Toos B. 1500005451187731003 Block Strong J. Crimus Treat 7230, Galveston County, Toos B. 1500005451187731003 Block Strong J. Crimus Treat 7	4500011540453333333	Plant Course 2 Course Trant 7000 C. L. C. C. T.	I-1/	Columbia S			72200-	اء				52.0==
1,0000US48167732800 Block Group J. Centus Treat 723, Galvestion County, Teas TX			TX	Galveston County	48	167	723000	2	490	695	1120	62.05%
130000348167773007 80c. Group 2, Census Tract 7236, Galveston County, Teas 1 X												
13000USBB187732000 80ck Group 1, Census Trat 2732, Galveston County, Teas 13000USBB187732000 80ck Group 1, Census Trat 2734, Galveston County, Teas 13000USBB187732000 80ck Group 2, Census Trat 2732, Galveston County, Teas 13000USBB187732000 80ck Group 2, Census Trat 2732, Galveston County, Teas 13000USBB187732000 80ck Group 2, Census Trat 2732, Galveston County, Teas 13000USBB187732000 80ck Group 2, Census Trat 2732, Galveston County, Teas 13000USBB187732000 80ck Group 2, Census Trat 2732, Galveston County, Teas 13000USBB187732000 80ck Group 2, Census Trat 2732, Galveston County, Teas 13000USBB187732000 80ck Group 2, Census Trat 2732, Galveston County, Teas 13000USBB187732000 80ck Group 3, Census Trat 2732, Galveston County, Teas 13000USBB187732000 80ck Group 3, Census Trat 2732, Galveston County, Teas 13000USBB187732000 80ck Group 3, Census Trat 2732, Galveston County, Teas 13000USBB187732000 80ck Group 3, Census Trat 2732, Galveston County, Teas 13000USBB187732000 80ck Group 3, Census Trat 2732, Galveston County, Teas 13000USBB187732000 80ck Group 3, Census Trat 2732, Galveston County, Teas 13000USBB187732000 80ck Group 3, Census Trat 2732, Galveston County, Teas 13000USBB187732000 80ck Group 3, Census Trat 2732, Galveston County, Teas 13000USBB187732000 80ck Group 3, Census Trat 2732, Galveston County, Teas 13000USBB187732000 80ck Group 3, Census Trat 2732, Galveston County, Teas 13000USBB187732000 80ck Group 3, Census Trat 2732, Galveston County, Teas 13000USBB187732000 80ck Group 3, Census Trat 2732, Galveston County, Teas 13000USBB187732000 80ck Group 3, Census Trat 2732, Galveston County, Teas 13000USBB187732000 80ck Group 3, Census Trat 2732, Galveston County, Teas 13000USBB187732000 80ck Group 3, Census Trat 2732, Galveston County, Teas 13000USBB187732000 80ck Group 3, Census Trat 2732, Galveston County, Teas 13000USBB187732000 80ck Group 3, Census Trat 2732, Galveston Count				,	_							
13000US48167723001 810c				+ · · · · · · · · · · · · · · · · · · ·	-							
15000US481F7724001 80ck Group 1, Census Tract 7236, Galveston Country, Teas Yabrit 1 72000US481F7724002 80ck Group 1, Census Tract 7236, Galveston Country, Teas Yabrit 1 72000US481F7724002 80ck Group 1, Census Tract 7236, Galveston Country, Teas Yabrit 1 72000US481F7724002 80ck Group 2, Census Tract 7236, Galveston Country, Teas Yabrit 1 72000US481F7724002 80ck Group 2, Census Tract 7236, Galveston Country, Teas Yabrit 1 72000US481F7724002 80ck Group 2, Census Tract 7236, Galveston Country, Teas Yabrit 1 72000US481F7724002 80ck Group 2, Census Tract 7236, Galveston Country, Teas Yabrit 1 72000US481F7724002 80ck Group 2, Census Tract 7236, Galveston Country, Teas Yabrit 1 72000US481F7724003 80ck Group 2, Census Tract 7236, Galveston Country, Teas Yabrit 1 72000US481F7724003 80ck Group 2, Census Tract 7236, Galveston Country, Teas Yabrit 1 72000US481F7724002 80ck Group 2, Census Tract 7236, Galveston Country, Teas Yabrit 1 72000US481F7724003 80ck Group 2, Census Tract 7236, Galveston Country, Teas Yabrit 1 72000US481F7724002 80ck Group 2, Census Tract 7236, Galveston Country, Teas Yabrit 1 72000US481F7724002 80ck Group 2, Census Tract 7236, Galveston Country, Teas Yabrit 1 72000US481F7724002 80ck Group 2, Census Tract 7236, Galveston Country, Teas Yabrit 1 72000US481F7724002 80ck Group 2, Census Tract 7236, Galveston Country, Teas Yabrit 1 72000US481F7724002 80ck Group 2, Census Tract 7236, Galveston Country, Teas Yabrit 1 72000US481F7724002 80ck Group 2, Census Tract 7236, Galveston Country, Teas Yabrit 1 72000US481F7724003 80ck Group 2, Census Tract 7236, Galveston Country, Teas Yabrit 1 72000US481F7724003 80ck Group 2, Census Tract 7236, Galveston Country, Teas Yabrit 1 72000US481F7724003 80ck Group 2, Census Tract 7236, Galveston Country, Teas Yabrit 1 72000US481F7724003 80ck Group 2, Census Tract 7236, Galveston Country, Teas Yabrit 1 72000US481F7724003 80ck Group 2, Census				· · · · · · · · · · · · · · · · · · ·								
15000U5481677239012 1000 Group J. Cereus Tract 725.00, Galveston Country, Teosa N. C. Selection Country, Teosa N. C. Sel				+ '+								
				· ·								42.55%
15000US481677738002 Dock Group 2, Census Tract 7238, Galveston County, Teas X Dockston County 48 167 723900 2 2 120 150 290 51.72				,								
	15000US481677236001	Block Group 1, Census Tract 7236, Galveston County, Texas	TX	Galveston County	48	167	723600	1	650	915	1920	47.66%
		Block Group 2, Census Tract 7237, Galveston County, Texas	TX	Galveston County	48	167	723700		660			69.47%
15000US481677240003 Block Group 2, Census Tract 7240, Galveston County, Teas 1	15000US481677243002	Block Group 2, Census Tract 7243, Galveston County, Texas	TX	Galveston County	48	167	724300	2	120	150	290	51.72%
1900US48157724000 Block Group 2, Census Tract 7240, Galveston County, Teas 17 Calveston County 48 167 724000 2 145 165 295 55.991 1900US48157724000 Block Group 1, Census Tract 7242, Galveston County, Teas 17 Calveston County 48 167 724000 1 240 300 300 300 6.921 1900US48167724000 Block Group 2, Census Tract 7243, Galveston County, Teas 17 Calveston County 48 167 724300 1 240 300 300 300 6.921 1900US48167724000 Block Group 3, Census Tract 7243, Galveston County, Teas 17 Calveston County 48 167 724300 1 240 300 300 300 6.921 1900US48167724000 Block Group 3, Census Tract 7243, Galveston County, Teas 17 Calveston County 48 167 724300 1 325 405 50.941 1900US481677239001 Block Group 3, Census Tract 7243, Galveston County, Teas 17 Calveston County 48 167 724300 1 325 405 50.941 1900US48167723900 Block Group 3, Census Tract 7243, Galveston County, Teas 17 Calveston County 48 167 72500 1 225 390 1355 45.951 1900US48167723900 Block Group 3, Census Tract 7243, Galveston County, Teas 17 Calveston County 48 167 72500 2 455 730 1115 64.899 1900US48167723900 Block Group 3, Census Tract 7243, Galveston County, Teas 17 Calveston County 48 167 725000 2 455 730 1115 64.899 1900US48167723900 Block Group 3, Census Tract 7243, Galveston County, Teas 17 Calveston County 48 167 723000 2 455 730 1115 64.899 1900US48167723900 Block Group 3, Census Tract 7243, Galveston County, Teas 17 Calveston County 48 167 723000 2 455 730 1125 64.899 1900US48167723900 Block Group 1, Census Tract 7240, Galveston County, Teas 17 Calveston County 48 167 723000 2 150	15000US481677238001	Block Group 1, Census Tract 7238, Galveston County, Texas	TX	Galveston County	48	167	723800	1	420	630	1295	48.65%
19000US4816777240001 Block Group 2, Census Tract 7242, Galveston County, Texas TX Galveston County 48 167 724300 1 240 300 300 76.521 19000US481677243001 Block Group 2, Census Tract 7243, Galveston County, Texas TX Galveston County 48 167 724300 1 240 300 300 76.521 19000US481677243005 Block Group 2, Census Tract 7243, Galveston County, Texas TX Galveston County 48 167 724300 1 240 300 300 76.521 19000US481677243005 Block Group 2, Census Tract 7243, Galveston County, Texas TX Galveston County 48 167 724300 5 700 920 1295 71.041 1205 1	15000US481677238003	Block Group 3, Census Tract 7238, Galveston County, Texas	TX	Galveston County	48	167	723800	3	355	530	1995	26.57%
	15000US481677240002	Block Group 2, Census Tract 7240, Galveston County, Texas	TX	Galveston County	48	167	724000	2	145	165	295	55.93%
15000US481677243005 8lock Group 4, Census Tract 7243, Galveston County, Texas TX Galveston County 48 167 724300 4 145 235 465 50.541	15000US481677242002	Block Group 2, Census Tract 7242, Galveston County, Texas	TX	Galveston County	48	167	724200	2	365	415	675	61.48%
15000US481677243005 8lock Group 5, Census Tract 7243, Galveston County, Texas TX Galveston County 48 167 724300 5 700 920 1295 71.041	15000US481677243001	Block Group 1, Census Tract 7243, Galveston County, Texas	TX	Galveston County	48	167	724300	1	240	300	390	76.92%
15000US481677258001 Block Group 1, Census Tract 7258, Galveston County, Texas TX Galveston County	15000US481677243004	Block Group 4, Census Tract 7243, Galveston County, Texas	TX	Galveston County	48	167	724300	4	145	235	465	50.54%
15000US481677257001 8lock Group J, Census Tract 7257, Galveston County, Texas TX Galveston County 48 167 725700 1 225 390 1355 28.781	15000US481677243005	Block Group 5, Census Tract 7243, Galveston County, Texas	TX	Galveston County	48	167	724300	5	700	920	1295	71.04%
15000US48167725002 Block Group 2, Census Tract 7256, Galveston County, Texas TX Galveston County 48 167 725600 2 455 730 1125 64.899 15000US481677232002 Block Group 2, Census Tract 7235, Galveston County, Texas TX Galveston County 48 167 723502 2 145 1540 2845 54.33 15000US48167723502 Block Group 3, Census Tract 7235, Galveston County, Texas TX Galveston County 48 167 723502 2 435 839 2495 35.878 15000US48167723502 Block Group 1, Census Tract 7235, Galveston County, Texas TX Galveston County 48 167 723502 3 235 480 1555 30.878 15000US48167723502 Block Group 1, Census Tract 72410, Galveston County, Texas TX Galveston County 48 167 723502 3 235 480 1555 45.648 15000US48167724001 Block Group 1, Census Tract 72410, Galveston County, Texas TX Galveston County 48 167 724200 1 100 400 990 41.678 15000US48167724001 Block Group 1, Census Tract 7240, Galveston County, Texas TX Galveston County 48 167 724200 1 100 400 990 41.678 15000US48167724001 Block Group 1, Census Tract 7240, Galveston County, Texas TX Galveston County 48 167 724000 1 75 145 200 72.500 15000US481677250001 Block Group 1, Census Tract 7260, Galveston County, Texas TX Galveston County 48 167 724000 1 75 145 200 72.500 15000US481677250002 Block Group 2, Census Tract 7260, Galveston County, Texas TX Galveston County 48 167 726000 1 100 245 990 26.341 15000US48167725000 Block Group 2, Census Tract 7260, Galveston County, Texas TX Galveston County 48 167 726000 1 100 245 990 26.341 15000US48167725000 Block Group 2, Census Tract 7260, Galveston County, Texas TX Galveston County 48 167 726000 2 155 175 7775 22.581 15000US48167725000 Block Group 2, Census Tract 7260, Galveston County, Texas TX Galveston County 48 167 725000 2 955 1495 2105 771.021 1500	15000US481677258001	Block Group 1, Census Tract 7258, Galveston County, Texas	TX	Galveston County	48	167	725800	1	355	450	825	54.55%
15000US48167723002 Block Group 2, Census Tract 7232, Galveston County, Texas TX Galveston County 48 167 723200 2 1145 1540 2845 54.131 15000US481677235024 Block Group 4, Census Tract 7235, Galveston County, Texas TX Galveston County 48 167 723502 4 435 855 2495 35.871 35.000US481677235002 Block Group 1, Census Tract 7235, Galveston County, Texas TX Galveston County 48 167 723502 3 235 446 1575 35.671 35	15000US481677257001	Block Group 1, Census Tract 7257, Galveston County, Texas	TX	Galveston County	48	167	725700	1	225	390	1355	28.78%
15000U5481677235024 Block Group 4, Census Tract 7235.02, Galveston County, Texas TX Galveston County 48 167 723502 4 435 895 2495 35.87* 15000U5481677235023 Block Group 3, Census Tract 7235.02, Galveston County, Texas TX Galveston County 48 167 723502 3 255 480 1555 30.87* 30.07* 30.00U5481677235003 Block Group 1, Census Tract 7295, Galveston County, Texas TX Galveston County 48 167 723502 1 275 360 555 64.86* 15000U5481677235003 Block Group 1, Census Tract 7241.01, Galveston County, Texas TX Galveston County 48 167 724200 1 1 1 1 1 1 1 1 1	15000US481677256002	Block Group 2, Census Tract 7256, Galveston County, Texas	TX	Galveston County	48	167	725600	2	455	730	1125	64.89%
15000U5481677235002	15000US481677232002	Block Group 2, Census Tract 7232, Galveston County, Texas	TX	Galveston County	48	167	723200	2	1145	1540	2845	54.13%
15000U5481677259001 Block Group 1, Census Tract 7259, Galveston County, Texas TX Galveston County 48 167 725900 1 355 445 975 45.645 15000U5481677241011 Block Group 1, Census Tract 7241, Galveston County, Texas TX Galveston County 48 167 724200 1 160 400 960 41.675 45.645 45	15000US481677235024	Block Group 4, Census Tract 7235.02, Galveston County, Texas	TX	Galveston County	48	167	723502	4	435	895	2495	35.87%
15000US481677241011 Block Group 1, Census Tract 7241.01, Galveston County, Texas TX Galveston County 48 167 724101 1 275 360 555 64.86f 15000US481677242001 Block Group 1, Census Tract 7242, Galveston County, Texas TX Galveston County 48 167 724200 1 160 400 960 41.675 15000US48167724001 Block Group 1, Census Tract 7237, Galveston County, Texas TX Galveston County 48 167 722400 1 75 145 200 72.505 15000US48167724001 Block Group 1, Census Tract 7230, Galveston County, Texas TX Galveston County 48 167 726000 1 75 145 200 72.505 15000US481677250001 Block Group 1, Census Tract 7250, Galveston County, Texas TX Galveston County 48 167 725000 1 100 245 930 26.348 15000US481677250002 Block Group 2, Census Tract 7252, Galveston County, Texas TX Galveston County 48 167 725200 2 710 1020 1330 76.698 15000US481677250002 Block Group 2, Census Tract 7252, Galveston County, Texas TX Galveston County 48 167 725200 2 710 1020 1330 76.698 15000US481677250002 Block Group 2, Census Tract 7261, Galveston County, Texas TX Galveston County 48 167 725200 2 965 1495 2105 71.022 15000US481677259001 Block Group 2, Census Tract 7262, Galveston County, Texas TX Galveston County 48 167 725200 2 965 1495 2105 71.022 15000US481677259002 Block Group 2, Census Tract 7263, Galveston County, Texas TX Galveston County 48 167 725200 2 965 1495 2105 71.022 15000US481677259001 Block Group 2, Census Tract 7263, Galveston County, Texas TX Galveston County 48 167 725200 2 965 1495 2105 71.022 15000US481677259002 Block Group 3, Census Tract 7264, Galveston County, Texas TX Galveston County 48 167 725200 2 965 1495 2105 750 855 1300 13000US481677258002 Block Group 3, Census Tract 7254, Galveston County, Texas TX Galveston County 48 167 725800 3 315 4	15000US481677235023	Block Group 3, Census Tract 7235.02, Galveston County, Texas	тх	Galveston County	48	167	723502	3	235	480	1555	30.87%
15000U5481677242001 Block Group 1, Census Tract 7242, Galveston County, Texas TX Galveston County 48 167 724200 1 160 400 960 41.675 15000U5481677240001 Block Group 1, Census Tract 7237, Galveston County, Texas TX Galveston County 48 167 724000 1 75 145 200 72.500 15000U5481677240001 Block Group 1, Census Tract 7240, Galveston County, Texas TX Galveston County 48 167 724000 1 75 145 200 72.500 15000U548167725002 Block Group 2, Census Tract 7250, Galveston County, Texas TX Galveston County 48 167 72500 2 710 1020 1330 76.695 15000U548167725002 Block Group 2, Census Tract 7250, Galveston County, Texas TX Galveston County 48 167 72500 2 710 1020 1330 76.695 15000U5481677250002 Block Group 2, Census Tract 7252, Galveston County, Texas TX Galveston County 48 167 72500 2 155 175 775 22.585 15000U548167725000 Block Group 2, Census Tract 7252, Galveston County, Texas TX Galveston County 48 167 72500 2 965 1495 2105 77.500 15000U548167725000 Block Group 2, Census Tract 7252, Galveston County, Texas TX Galveston County 48 167 72500 2 965 1495 2105 71.000 15000U548167725000 Block Group 1, Census Tract 7252, Galveston County, Texas TX Galveston County 48 167 72500 1 415 1010 1365 73.995 15000U548167725001 Block Group 2, Census Tract 7252, Galveston County, Texas TX Galveston County 48 167 72500 2 570 865 1330 65.045 15000U548167725001 Block Group 1, Census Tract 7252, Galveston County, Texas TX Galveston County 48 167 72500 1 970 1530 200 576.31 15000U548167725003 Block Group 2, Census Tract 7254, Galveston County, Texas TX Galveston County 48 167 72500 1 970 1530 200 576.31 15000U548167725000 Block Group 3, Census Tract 7254, Galveston County, Texas TX Galveston County 48 167 72500 1 970 1530 200 576.31 15000U548167725000 Block Group 2, Census Tract 7254, Galveston County, Texas TX Galveston County 48 167 72500 2 400 565 240	15000US481677259001	Block Group 1, Census Tract 7259, Galveston County, Texas	TX	Galveston County	48	167	725900	1	355	445	975	45.64%
15000U5481677237001 Block Group 1, Census Tract 7237, Galveston County, Texas TX Galveston County 48 167 723700 1 290 500 905 55.255 15000U5481677240001 Block Group 1, Census Tract 7240, Galveston County, Texas TX Galveston County 48 167 724000 1 75 145 200 72.500 15000U548167725002 Block Group 1, Census Tract 7250, Galveston County, Texas TX Galveston County 48 167 726000 1 100 245 930 25.345 15000U548167725002 Block Group 2, Census Tract 7252, Galveston County, Texas TX Galveston County 48 167 725000 2 710 1020 1330 76.699 15000U548167725002 Block Group 2, Census Tract 7252, Galveston County, Texas TX Galveston County 48 167 726000 2 155 175 175 175 175 125.898 15000U548167725002 Block Group 2, Census Tract 7252, Galveston County, Texas TX Galveston County 48 167 726000 2 965 1495 2105 71.023 15000U5481677259002 Block Group 2, Census Tract 7252, Galveston County, Texas TX Galveston County 48 167 725000 2 965 1495 2105 71.023 15000U5481677259002 Block Group 1, Census Tract 7259, Galveston County, Texas TX Galveston County 48 167 725000 1 415 1010 1365 73.999 15000U5481677259002 Block Group 1, Census Tract 7259, Galveston County, Texas TX Galveston County 48 167 725000 1 970 1530 2005 76.315 15000U5481677254003 Block Group 1, Census Tract 7254, Galveston County, Texas TX Galveston County 48 167 725000 1 970 1530 2005 76.315 15000U5481677254003 Block Group 3, Census Tract 7254, Galveston County, Texas TX Galveston County 48 167 725000 1 970 1530 2005 76.315 15000U5481677254002 Block Group 3, Census Tract 7254, Galveston County, Texas TX Galveston County 48 167 725000 1 970 1530 2005 76.315 15000U5481677254002 Block Group 2, Census Tract 7254, Galveston County, Texas TX Galveston County 48 167 725000 2 1800	15000US481677241011	Block Group 1, Census Tract 7241.01, Galveston County, Texas	TX	Galveston County	48	167	724101	1	275	360	555	64.86%
15000US481677237001 Block Group 1, Census Tract 7237, Galveston County, Texas TX Galveston County 48 167 723700 1 290 500 905 55.255 15000US481677240001 Block Group 1, Census Tract 7240, Galveston County, Texas TX Galveston County 48 167 726000 1 75 145 200 72.500 1 15000US48167725002 Block Group 2, Census Tract 7250, Galveston County, Texas TX Galveston County 48 167 72500 2 710 1020 1330 76.695 15000US48167725002 Block Group 2, Census Tract 7251, Galveston County, Texas TX Galveston County 48 167 72500 2 710 1020 1330 76.695 15000US48167725002 Block Group 2, Census Tract 7252, Galveston County, Texas TX Galveston County 48 167 726000 2 155 175 775 22.585 15000US48167725002 Block Group 2, Census Tract 7252, Galveston County, Texas TX Galveston County 48 167 726000 2 965 1495 2105 71.025 7	15000US481677242001	Block Group 1, Census Tract 7242, Galveston County, Texas	TX	Galveston County	48	167	724200	1	160	400	960	41.67%
15000U5481677250001 Block Group 1, Census Tract 7250, Galveston County, Texas TX Galveston County 48 167 725000 2 710 1020 1330 76.699 15000U5481677252002 Block Group 2, Census Tract 7251, Galveston County, Texas TX Galveston County 48 167 725000 2 155 175			TX		48	167	723700	1	290	500	905	55.25%
15000U5481677250001 Block Group 1, Census Tract 7260, Galveston County, Texas TX Galveston County 48 167 725000 2 710 1020 1330 76.699 15000U5481677252002 Block Group 2, Census Tract 7252, Galveston County, Texas TX Galveston County 48 167 725000 2 155 175 775 22.589 15000U5481677252002 Block Group 2, Census Tract 7261, Galveston County, Texas TX Galveston County 48 167 726200 2 155 175 775 22.589 15000U5481677252001 Block Group 2, Census Tract 7262, Galveston County, Texas TX Galveston County 48 167 726200 2 965 1495 2105 71.025 15000U5481677259001 Block Group 2, Census Tract 7229, Galveston County, Texas TX Galveston County 48 167 725900 2 570 865 1330 65.049 15000U5481677259001 Block Group 1, Census Tract 7259, Galveston County, Texas TX Galveston County 48 167 725900 2 570 865 1330 65.049 15000U5481677259001 Block Group 1, Census Tract 7259, Galveston County, Texas TX Galveston County 48 167 725900 2 570 865 1330 65.049 15000U548167725900 Block Group 1, Census Tract 7250, Galveston County, Texas TX Galveston County 48 167 72500 1 970 1530 2005 76.319 15000U548167725900 Block Group 3, Census Tract 7254, Galveston County, Texas TX Galveston County 48 167 72500 3 315 400 1070 37.389 15000U548167725900 Block Group 3, Census Tract 7254, Galveston County, Texas TX Galveston County 48 167 72500 2 460 565 845 66.869 15000U548167725400 Block Group 3, Census Tract 7254, Galveston County, Texas TX Galveston County 48 167 72500 2 180 1200 1540 83.775 15000U5481677254000 Block Group 3, Census Tract 7254, Galveston County, Texas TX Galveston County 48 167 72500 2 180 1200 1540 83.775 15000U5481677254000 Block Group 3, Census Tract 7244, Galveston County, Texas TX Galveston County 48 167 72400 2 330 305 420 335 39	15000US481677240001	Block Group 1, Census Tract 7240, Galveston County, Texas	тх	Galveston County	48	167	724000	1	75	145	200	72.50%
15000U5481677252002 Block Group 2, Census Tract 7252, Galveston County, Texas TX Galveston County 48 167 725200 2 710 1020 1330 76.691 15000U5481677261002 Block Group 2, Census Tract 7261, Galveston County, Texas TX Galveston County 48 167 726100 2 155 175 775 22.581 15000U5481677262002 Block Group 2, Census Tract 7262, Galveston County, Texas TX Galveston County 48 167 726000 2 965 1495 2105 71.025 71.			тх	Galveston County	48	167	726000	1	100	245	930	26.34%
15000US48167725002 Block Group 2, Census Tract 7261, Galveston County, Texas TX Galveston County 48 167 726100 2 155 175 775 22.581 15000US48167725002 Block Group 2, Census Tract 7262, Galveston County, Texas TX Galveston County 48 167 72600 2 965 1495 2105 71.025 15000US481677259001 Block Group 1, Census Tract 7229, Galveston County, Texas TX Galveston County 48 167 722900 1 415 1010 1365 73.995 15000US481677259002 Block Group 2, Census Tract 7229, Galveston County, Texas TX Galveston County 48 167 722900 1 415 1010 1365 73.995 15000US481677259002 Block Group 3, Census Tract 7235.01, Galveston County, Texas TX Galveston County 48 167 725900 2 570 865 1330 65.045 15000US481677259001 Block Group 1, Census Tract 7235.01, Galveston County, Texas TX Galveston County 48 167 72590 1 50 55 400 13.755 15000US481677259001 Block Group 3, Census Tract 7254, Galveston County, Texas TX Galveston County 48 167 725400 1 970 1530 2005 76.313 15000US481677259003 Block Group 3, Census Tract 7254, Galveston County, Texas TX Galveston County 48 167 725800 3 555 865 2010 43.035 15000US481677258003 Block Group 3, Census Tract 7258, Galveston County, Texas TX Galveston County 48 167 725800 3 555 865 2010 43.035 15000US481677258002 Block Group 2, Census Tract 7258, Galveston County, Texas TX Galveston County 48 167 725800 2 460 565 845 66.865 15000US481677246002 Block Group 2, Census Tract 7244, Galveston County, Texas TX Galveston County 48 167 724600 2 1180 1290 1540 83.775 15000US48167724000 Block Group 2, Census Tract 7244, Galveston County, Texas TX Galveston County 48 167 724400 2 325 395 740 53.385 15000US48167724000 Block Group 2, Census Tract 7244, Galveston County, Texas TX Galveston County 48 167 724400 2 325 395 740 53.385 15000US48167724000 Block Group 2, Census Tract 7244, Galveston County, Texas TX Galveston County 48 167 724400 1 500 825 1285 64.205 15000US48167724000 Block Group 2, Census Tract 7244, Galveston County, Texas TX Galveston County 48 167 724400 2 335 395 740 53.385 15000US48167724000 Block Group 2, Census			тх	Galveston County	48	167	725200	2	710	1020	1330	76.69%
15000US48167725002 Block Group 2, Census Tract 7262, Galveston County, Texas TX Galveston County 48 167 726200 2 965 1495 2105 71.025 15000US48167725901 Block Group 1, Census Tract 7229, Galveston County, Texas TX Galveston County 48 167 722900 1 415 1010 1365 73.995 15000US48167725902 Block Group 2, Census Tract 7259, Galveston County, Texas TX Galveston County 48 167 725900 2 570 865 1330 65.049 15000US48167725011 Block Group 1, Census Tract 7235.01, Galveston County, Texas TX Galveston County 48 167 725900 1 500 5 5 400 13.755 15000US48167725011 Block Group 1, Census Tract 7225, Galveston County, Texas TX Galveston County 48 167 72500 1 970 1530 2005 76.315 15000US481677254003 Block Group 3, Census Tract 7225, Galveston County, Texas TX Galveston County 48 167 72500 3 315 400 1070 37.385 15000US481677258003 Block Group 3, Census Tract 7258, Galveston County, Texas TX Galveston County 48 167 72500 3 315 400 1070 37.385 15000US481677258002 Block Group 3, Census Tract 7258, Galveston County, Texas TX Galveston County 48 167 72500 3 525 865 2010 43.035 15000US481677258002 Block Group 2, Census Tract 7258, Galveston County, Texas TX Galveston County 48 167 72500 3 525 865 2010 43.035 15000US481677258002 Block Group 2, Census Tract 7258, Galveston County, Texas TX Galveston County 48 167 72500 3 525 865 2010 43.035 15000US48167724000 Block Group 2, Census Tract 7244, Galveston County, Texas TX Galveston County 48 167 72400 2 1180 1290 1540 83.775 15000US481677244002 Block Group 2, Census Tract 7244, Galveston County, Texas TX Galveston County 48 167 72400 2 325 395 740 53.385 15000US481677244002 Block Group 2, Census Tract 7244, Galveston County, Texas TX Galveston County 48 167 724400 1 500 825 1285 64.205 15000US481677244002 Block Group 2, Census Tract 7244, Galveston County, Texas TX Galveston County 48 167 724400 2 325 395 740 53.385 15000US481677244002 Block Group 2, Census Tract 7244, Galveston County, Texas TX Galveston County 48 167 724400 2 325 380 355 240 355 325 325 325 325 325 325 325 325 325				· · · · · · · · · · · · · · · · · · ·								
15000US481677229001 Block Group 1, Census Tract 7229, Galveston County, Texas TX Galveston County 48 167 722900 1 415 1010 1365 73.995 15000US481677225002 Block Group 2, Census Tract 7259, Galveston County, Texas TX Galveston County 48 167 725900 2 570 865 1330 65.045 15000US481677235011 Block Group 1, Census Tract 7235.01, Galveston County, Texas TX Galveston County 48 167 723501 1 50 55 400 13.755 15000US481677225001 Block Group 1, Census Tract 7254, Galveston County, Texas TX Galveston County 48 167 722600 1 970 1530 2005 76.315 15000US481677258003 Block Group 3, Census Tract 7254, Galveston County, Texas TX Galveston County 48 167 725400 3 315 400 1070 37.385 15000US481677258003 Block Group 3, Census Tract 7258, Galveston County, Texas TX Galveston County 48 167 725800 3 525 865 2010 43.035 15000US481677258002 Block Group 2, Census Tract 7258, Galveston County, Texas TX Galveston County 48 167 725800 3 525 865 2010 43.035 15000US481677258002 Block Group 2, Census Tract 7258, Galveston County, Texas TX Galveston County 48 167 725800 2 460 565 845 66.865 15000US48167724002 Block Group 2, Census Tract 7246, Galveston County, Texas TX Galveston County 48 167 724600 2 1180 1290 1540 83.775 15000US481677244002 Block Group 2, Census Tract 7244, Galveston County, Texas TX Galveston County 48 167 724600 2 1180 1290 1540 83.775 15000US481677244001 Block Group 2, Census Tract 7244, Galveston County, Texas TX Galveston County 48 167 724400 2 325 395 740 53.385 15000US481677244001 Block Group 1, Census Tract 7247, Galveston County, Texas TX Galveston County 48 167 724400 1 500 825 1285 64.205 15000US481677224002 Block Group 2, Census Tract 7247, Galveston County, Texas TX Galveston County 48 167 724400 1 500 825 1285 64.205 15000US481677224001 Block Group 2, Census Tract 7247, Galveston County, Texas TX Galveston County 48 167 72400 2 630 810 1230 65.855 12000US48167723502 Block Group 2, Census Tract 7247, Galveston County, Texas TX Galveston County 48 167 72400 2 630 810 1230 65.855 12000US481677235002 Block Group 2, C				· ·								71.02%
15000US481677259002 Block Group 2, Census Tract 7259, Galveston County, Texas TX Galveston County 48 167 725900 2 570 865 1330 65.045 15000US481677259011 Block Group 1, Census Tract 7235.01, Galveston County, Texas TX Galveston County 48 167 723501 1 50 55 400 13.755 15000US481677259001 Block Group 3, Census Tract 7254, Galveston County, Texas TX Galveston County 48 167 725900 3 315 400 1070 37.385 15000US481677259003 Block Group 3, Census Tract 7254, Galveston County, Texas TX Galveston County 48 167 725900 3 315 400 1070 37.385 15000US481677259003 Block Group 3, Census Tract 7258, Galveston County, Texas TX Galveston County 48 167 725900 3 525 865 2010 43.035 15000US481677259002 Block Group 2, Census Tract 7258, Galveston County, Texas TX Galveston County 48 167 725900 2 460 555 845 66.865 15000US481677259002 Block Group 2, Census Tract 7258, Galveston County, Texas TX Galveston County 48 167 725900 2 1180 1290 1540 33.775 15000US481677249002 Block Group 3, Census Tract 7244, Galveston County, Texas TX Galveston County 48 167 724900 2 1180 1290 1540 33.775 78.50				· ·	_							
15000US481677235011 Block Group 1, Census Tract 7235.01, Galveston County, Texas TX Galveston County 48 167 723501 1 50 55 400 13.755 15000US481677226001 Block Group 1, Census Tract 7225, Galveston County, Texas TX Galveston County 48 167 722600 1 970 1530 2005 76.315 15000US481677254003 Block Group 3, Census Tract 7254, Galveston County, Texas TX Galveston County 48 167 725400 3 315 400 1070 37.385 15000US481677258003 Block Group 3, Census Tract 7258, Galveston County, Texas TX Galveston County 48 167 725800 3 525 865 2010 43.035 15000US481677258002 Block Group 2, Census Tract 7258, Galveston County, Texas TX Galveston County 48 167 725800 2 460 565 845 66.865 15000US481677246002 Block Group 2, Census Tract 7246, Galveston County, Texas TX Galveston County 48 167 724600 2 1180 1290 1540 33.775 15000US481677244002 Block Group 3, Census Tract 7244, Galveston County, Texas TX Galveston County 48 167 724400 2 325 395 740 53.385 15000US481677244002 Block Group 2, Census Tract 7244, Galveston County, Texas TX Galveston County 48 167 724400 1 500 825 1285 64.285 15000US481677244002 Block Group 2, Census Tract 7244, Galveston County, Texas TX Galveston County 48 167 724400 1 500 825 1285 64.285 15000US481677244002 Block Group 2, Census Tract 7244, Galveston County, Texas TX Galveston County 48 167 724400 1 500 825 1285 64.285 15000US481677247002 Block Group 2, Census Tract 7247, Galveston County, Texas TX Galveston County 48 167 724700 2 630 810 1230 65.855 15000US481677249002 Block Group 2, Census Tract 7235, Galveston County, Texas TX Galveston County 48 167 724700 2 630 810 1230 65.855 15000US481677235002 Block Group 2, Census Tract 7235, Galveston County, Texas TX Galveston County 48 167 724700 2 630 810 1230 65.855 15000US481677235002 Block Group 2, Census Tract 7235, Galveston County, Texas TX Galveston County 48 167 724700 2 630 810 1230 65.855 15000US481677235002 Block Group 2, Census Tract 7235, Galveston County, Texas TX Galveston County 48 167 724700 2 630 810 1235 64.855 1205 66.855 15000US481677234003 Blo				†	-							
15000US481677226001 Block Group 1, Census Tract 7226, Galveston County, Texas TX Galveston County 48 167 722600 1 970 1530 2005 76.313 15000US481677254003 Block Group 3, Census Tract 7254, Galveston County, Texas TX Galveston County 48 167 725400 3 315 400 1070 37.385 15000US481677258003 Block Group 3, Census Tract 7258, Galveston County, Texas TX Galveston County 48 167 725800 3 525 865 2010 43.035 15000US481677258002 Block Group 2, Census Tract 7258, Galveston County, Texas TX Galveston County 48 167 725800 2 460 565 845 66.865 15000US481677246002 Block Group 2, Census Tract 7246, Galveston County, Texas TX Galveston County 48 167 724600 2 1180 1290 1540 33.775 15000US481677244002 Block Group 3, Census Tract 7244, Galveston County, Texas TX Galveston County 48 167 72400 2 325 395 740 53.385 15000US481677244002 Block Group 2, Census Tract 7244, Galveston County, Texas TX Galveston County 48 167 724400 1 500 825 1285 64.205 15000US481677244002 Block Group 2, Census Tract 7244, Galveston County, Texas TX Galveston County 48 167 724400 1 500 825 1285 64.205 15000US481677247002 Block Group 2, Census Tract 7247, Galveston County, Texas TX Galveston County 48 167 724700 2 630 810 1230 65.855 15000US481677235002 Block Group 2, Census Tract 7247, Galveston County, Texas TX Galveston County 48 167 724700 2 630 810 1230 65.855 15000US481677235002 Block Group 2, Census Tract 7235, Galveston County, Texas TX Galveston County 48 167 724700 2 630 810 1230 65.855 15000US481677235002 Block Group 2, Census Tract 7235, Galveston County, Texas TX Galveston County 48 167 724700 2 630 810 1230 65.855 15000US481677235002 Block Group 2, Census Tract 7235, Galveston County, Texas TX Galveston County 48 167 724700 2 630 810 1230 65.855 15000US481677235002 Block Group 2, Census Tract 7235, Galveston County, Texas TX Galveston County 48 167 724700 2 630 810 1230 65.855 15000US481677235003 Block Group 2, Census Tract 7235, Galveston County, Texas TX Galveston County 48 167 723500 3 370 555 2360 235 235 235 235 235 235 235 235 235 235						-						
15000US481677254003 Block Group 3, Census Tract 7254, Galveston County, Texas TX Galveston County 48 167 725400 3 315 400 1070 37.383 15000US481677258003 Block Group 3, Census Tract 7258, Galveston County, Texas TX Galveston County 48 167 725800 3 525 865 2010 43.033 15000US481677258002 Block Group 2, Census Tract 7258, Galveston County, Texas TX Galveston County 48 167 725800 2 460 565 845 66.865 15000US481677246002 Block Group 2, Census Tract 7246, Galveston County, Texas TX Galveston County 48 167 725800 2 1180 1290 1540 33.779 15000US481677244003 Block Group 3, Census Tract 7244, Galveston County, Texas TX Galveston County 48 167 72400 2 1180 1290 1540 33.779 15000US481677244002 Block Group 2, Census Tract 7244, Galveston County, Texas TX Galveston County 48 167 72400 2 325 395 740 53.383 15000US481677244001 Block Group 1, Census Tract 7244, Galveston County, Texas TX Galveston County 48 167 72400 1 500 825 1285 64.209 15000US481677247002 Block Group 2, Census Tract 7247, Galveston County, Texas TX Galveston County 48 167 724700 2 630 810 1230 65.859 15000US481677235022 Block Group 2, Census Tract 7235, Galveston County, Texas TX Galveston County 48 167 723500 2 380 955 2940 32.488 15000US481677235022 Block Group 2, Census Tract 7235, Galveston County, Texas TX Galveston County 48 167 723500 2 380 955 2940 32.488 15000US48167723502 Block Group 2, Census Tract 7235, Galveston County, Texas TX Galveston County 48 167 723500 2 450 685 1205 68.859 15000US481677235002 Block Group 2, Census Tract 7235, Galveston County, Texas TX Galveston County 48 167 723500 2 450 685 1205 68.859 15000US481677235003 Block Group 3, Census Tract 7235, Galveston County, Texas TX Galveston County 48 167 723500 2 450 685 1205 68.859 15000US481677235003 Block Group 3, Census Tract 7234, Galveston County, Texas TX Galveston County 48 167 723500 3 370 555 2360 235 1360 235 13600US481677234003 Block Group 3, Census Tract 7234, Galveston County, Texas TX Galveston County 48 167 723500 3 370 555 2360 235 235 2350 2350 2350 2350 2350 2350												
15000US481677258003 Block Group 3, Census Tract 7258, Galveston County, Texas TX Galveston County 48 167 725800 3 525 865 2010 43.03 15000US481677258002 Block Group 2, Census Tract 7258, Galveston County, Texas TX Galveston County 48 167 725800 2 460 565 845 66.865 15000US481677246002 Block Group 2, Census Tract 7246, Galveston County, Texas TX Galveston County 48 167 724600 2 1180 1290 1540 83.775 15000US481677244002 Block Group 3, Census Tract 7244, Galveston County, Texas TX Galveston County 48 167 724600 3 3 305 420 535 78.505 15000US481677244002 Block Group 2, Census Tract 7244, Galveston County, Texas TX Galveston County 48 167 724400 2 325 395 740 53.385 15000US481677244001 Block Group 1, Census Tract 7244, Galveston County, Texas TX Galveston County 48 167 724400 1 500 825 1285 64.205 15000US481677247002 Block Group 2, Census Tract 7247, Galveston County, Texas TX Galveston County 48 167 724700 2 630 810 1230 65.855 15000US481677235022 Block Group 2, Census Tract 7247, Galveston County, Texas TX Galveston County 48 167 723502 2 380 955 2940 32.485 15000US481677229002 Block Group 2, Census Tract 7229, Galveston County, Texas TX Galveston County 48 167 722500 2 380 955 2940 32.485 15000US481677229002 Block Group 2, Census Tract 7229, Galveston County, Texas TX Galveston County 48 167 722500 2 380 955 2940 32.485 15000US481677229002 Block Group 2, Census Tract 7229, Galveston County, Texas TX Galveston County 48 167 722500 2 380 955 2940 32.485 15000US481677229002 Block Group 2, Census Tract 7229, Galveston County, Texas TX Galveston County 48 167 722500 2 380 955 2940 32.485 15000US481677229002 Block Group 2, Census Tract 7229, Galveston County, Texas TX Galveston County 48 167 722500 1 2 2 350 685 1205 685 1205 56.855 15000US481677229002 Block Group 3, Census Tract 7229, Galveston County, Texas TX Galveston County 48 167 722500 3 3 370 555 2940 32.485 15000US481677229003 Block Group 3, Census Tract 7234, Galveston County, Texas TX Galveston County 48 167 722500 3 3 370 555 2150 255.855 15000US48167723400				· · · · · · · · · · · · · · · · · · ·								37.38%
1500US481677258002 Block Group 2, Census Tract 7258, Galveston County, Texas TX Galveston County 48 167 725800 2 460 565 845 66.865 1500US481677246002 Block Group 2, Census Tract 7246, Galveston County, Texas TX Galveston County 48 167 724600 2 1180 1290 1540 83.779 1500US481677243003 Block Group 3, Census Tract 7243, Galveston County, Texas TX Galveston County 48 167 724300 3 305 420 535 78.500 1500US481677244002 Block Group 2, Census Tract 7244, Galveston County, Texas TX Galveston County 48 167 724400 2 325 395 740 53.389 1500US481677244001 Block Group 1, Census Tract 7244, Galveston County, Texas TX Galveston County 48 167 724400 1 500 825 1285 64.200 1500US481677247002 Block Group 2, Census Tract 7247, Galveston County, Texas TX Galveston County 48 167 724700 2 630 810 1230 65.850 1500US481677235022 Block Group 2, Census Tract 7235.02, Galveston County, Texas TX Galveston County 48 167 723502 2 380 955 2940 32.480 1500US481677229002 Block Group 2, Census Tract 7229, Galveston County, Texas TX Galveston County 48 167 722900 2 450 685 1205 56.850 1500US48167725001 Block Group 1, Census Tract 7261, Galveston County, Texas TX Galveston County 48 167 722900 1 215 425 1460 29.115 1500US481677234003 Block Group 3, Census Tract 7234, Galveston County, Texas TX Galveston County 48 167 722900 1 215 425 1460 29.115 1500US481677234003 Block Group 3, Census Tract 7234, Galveston County, Texas TX Galveston County 48 167 723400 3 370 555 2150 25.815 1500US481677234003 Block Group 3, Census Tract 7234, Galveston County, Texas TX Galveston County 48 167 723400 3 370 555 2150 25.815 1500US481677234003 Block Group 3, Census Tract 7234, Galveston County, Texas TX Galveston County 48 167 723400 3 370 555 2150 25.815 1500US481677234003 Block Group 3, Census Tract 7234, Galveston County, Texas TX Galveston County 48 167 723400 3 370 555 2150 25.815 1500US481677234003 Block Group 3, Census Tract 7234, Galveston County, Texas TX Galveston County 48 167 723400 3 370 555 2150 25.815 1500US481677234003 Block Group 3, Census Tract 723				+ '+								
15000US481677246002 Block Group 2, Census Tract 7246, Galveston County, Texas TX Galveston County 48 167 724600 2 1180 1290 1540 83.775 15000US481677243003 Block Group 3, Census Tract 7243, Galveston County, Texas TX Galveston County 48 167 724300 3 3 305 420 535 78.503 15000US481677244002 Block Group 2, Census Tract 7244, Galveston County, Texas TX Galveston County 48 167 724400 2 325 395 740 53.383 15000US481677244001 Block Group 1, Census Tract 7244, Galveston County, Texas TX Galveston County 48 167 724400 1 500 825 1285 64.203 15000US481677247002 Block Group 2, Census Tract 7247, Galveston County, Texas TX Galveston County 48 167 724700 2 630 810 1230 65.853 15000US481677235022 Block Group 2, Census Tract 7235.02, Galveston County, Texas TX Galveston County 48 167 723502 2 380 955 2940 32.483 15000US481677229002 Block Group 2, Census Tract 7229, Galveston County, Texas TX Galveston County 48 167 722900 2 450 685 1205 56.853 15000US481677250003 Block Group 1, Census Tract 7261, Galveston County, Texas TX Galveston County 48 167 722900 1 2 450 685 1205 56.853 15000US481677234003 Block Group 3, Census Tract 7234, Galveston County, Texas TX Galveston County 48 167 722900 1 2 450 685 1205 56.853 15000US481677234003 Block Group 3, Census Tract 7234, Galveston County, Texas TX Galveston County 48 167 722900 1 2 450 685 1205 56.853 15000US481677234003 Block Group 3, Census Tract 7234, Galveston County, Texas TX Galveston County 48 167 722900 1 2 150 425 1460 29.115 15000US481677234003 Block Group 3, Census Tract 7234, Galveston County, Texas TX Galveston County 48 167 723400 3 370 555 2150 25.815 15000US481677234003 Block Group 3, Census Tract 7234, Galveston County, Texas TX Galveston County 48 167 723400 3 370 555 2150 25.815 15000US481677234003 Block Group 3, Census Tract 7234, Galveston County, Texas TX Galveston County 48 167 723400 3 370 555 2150 25.815 15000US481677234003 Block Group 3, Census Tract 7234, Galveston County, Texas TX Galveston County 48 167 723400 3 370 555 2150 25.815 15000US481677234003 Blo				†								
1500US481677243003 Block Group 3, Census Tract 7243, Galveston County, Texas TX Galveston County 48 167 724300 3 305 420 535 78.503 1500US481677244002 Block Group 2, Census Tract 7244, Galveston County, Texas TX Galveston County 48 167 724400 2 325 395 740 53.388 1500US481677244001 Block Group 1, Census Tract 7244, Galveston County, Texas TX Galveston County 48 167 724400 1 500 825 1285 64.209 1500US481677247002 Block Group 2, Census Tract 7247, Galveston County, Texas TX Galveston County 48 167 724700 2 630 810 1230 65.859 1500US481677235022 Block Group 2, Census Tract 7235.02, Galveston County, Texas TX Galveston County 48 167 723502 2 380 955 2940 32.489 1500US481677229002 Block Group 2, Census Tract 7229, Galveston County, Texas TX Galveston County 48 167 722900 2 450 685 1205 56.859 1500US48167725001 Block Group 1, Census Tract 7261, Galveston County, Texas TX Galveston County 48 167 726100 1 215 425 1460 29.119 1500US481677234003 Block Group 3, Census Tract 7234, Galveston County, Texas TX Galveston County 48 167 723400 3 370 555 2150 25.819 1500US481677234003 Block Group 3, Census Tract 7234, Galveston County, Texas TX Galveston County 48 167 723400 3 370 555 2150 25.819 1500US481677234003 Block Group 3, Census Tract 7234, Galveston County, Texas TX Galveston County 48 167 723400 3 370 555 2150 25.819 1500US481677234003 Block Group 3, Census Tract 7234, Galveston County, Texas TX Galveston County 48 167 723400 3 370 555 2150 25.819 1500US481677234003 Block Group 3, Census Tract 7234, Galveston County, Texas TX Galveston County 48 167 723400 3 370 555 2150 25.819 1500US481677234003 Block Group 3, Census Tract 7234, Galveston County, Texas TX Galveston County 48 167 723400 3 370 555 2150 25.819 1500US481677234003 Block Group 3, Census Tract 7234, Galveston County, Texas TX Galveston County 48 167 723400 3 370 555 2150 25.819 1500US481677234003 Block Group 3, Census Tract 7234, Galveston County, Texas TX Galveston County 48 167 723400 3 370 555 2150 25.819 1500US481677234003 Block Group 3, Census Tract 7234												
1500US481677244002 Block Group 2, Census Tract 7244, Galveston County, Texas TX Galveston County 48 167 724400 2 325 395 740 53.383 1500US481677244001 Block Group 1, Census Tract 7244, Galveston County, Texas TX Galveston County 48 167 724400 1 500 825 1285 64.205 1500US481677247002 Block Group 2, Census Tract 7247, Galveston County, Texas TX Galveston County 48 167 724700 2 630 810 1230 65.855 1500US481677235022 Block Group 2, Census Tract 7235.02, Galveston County, Texas TX Galveston County 48 167 723502 2 380 955 2940 32.485 1500US481677229002 Block Group 2, Census Tract 7229, Galveston County, Texas TX Galveston County 48 167 722900 2 450 685 1205 56.855 1500US48167725001 Block Group 1, Census Tract 7261, Galveston County, Texas TX Galveston County 48 167 726100 1 215 425 1460 29.115 1500US481677234003 Block Group 3, Census Tract 7234, Galveston County, Texas TX Galveston County 48 167 723400 3 370 555 2150 25.815 1500US481677234003 Block Group 3, Census Tract 7234, Galveston County, Texas TX Galveston County 48 167 723400 3 370 555 2150 25.815 1500US481677234003 Block Group 3, Census Tract 7234, Galveston County, Texas TX Galveston County 48 167 723400 3 370 555 2150 25.815 1500US481677234003 Block Group 3, Census Tract 7234, Galveston County, Texas TX Galveston County 48 167 723400 3 370 555 2150 25.815 1500US481677234003 Block Group 3, Census Tract 7234, Galveston County, Texas TX Galveston County 48 167 723400 3 370 555 2150 25.815 1500US481677234003 Block Group 3, Census Tract 7234, Galveston County, Texas TX Galveston County 48 167 723400 3 370 555 2150 25.815 1500US481677234003 Block Group 3, Census Tract 7234, Galveston County, Texas TX Galveston County 48 167 723400 3 370 555 2150 25.815 1500US48167723400 3 1500US481677234003 Block Group 3, Census Tract 7234, Galveston County, Texas TX Galveston County 48 167 723400 3 370 555 2150 25.815 1500US48167723400 3 150				-								
1500US481677244001 Block Group 1, Census Tract 7244, Galveston County, Texas TX Galveston County 48 167 724400 1 500 825 1285 64.20 1500US481677247002 Block Group 2, Census Tract 7247, Galveston County, Texas TX Galveston County 48 167 724700 2 630 810 1230 65.85 1500US481677235022 Block Group 2, Census Tract 7235.02, Galveston County, Texas TX Galveston County 48 167 723502 2 380 955 2940 32.48 1500US481677229002 Block Group 2, Census Tract 7229, Galveston County, Texas TX Galveston County 48 167 722900 2 450 685 1205 56.85 1500US481677261001 Block Group 1, Census Tract 7261, Galveston County, Texas TX Galveston County 48 167 726100 1 215 425 1460 29.11 1500US481677234003 Block Group 3, Census Tract 7234, Galveston County, Texas TX Galveston County 48 167 723400 3 370 555 2150 25.81 1500US481677234003 Block Group 3, Census Tract 7234, Galveston County, Texas TX Galveston County 48 167 723400 3 370 555 2150 25.81 1500US481677234003 Block Group 3, Census Tract 7234, Galveston County, Texas TX Galveston County 48 167 723400 3 370 555 2150 25.81 1500US481677234003 Block Group 3, Census Tract 7234, Galveston County, Texas TX Galveston County 48 167 723400 3 370 555 2150 25.81 1500US481677234003 Block Group 3, Census Tract 7234, Galveston County, Texas TX Galveston County 48 167 723400 3 370 555 2150 25.81 1500US481677234003 Block Group 3, Census Tract 7234, Galveston County, Texas TX Galveston County 48 167 723400 3 370 555 2150 25.81 1500US48167723400 3 2500US48167723400 3 2500US48167												
15000US481677247002 Block Group 2, Census Tract 7247, Galveston County, Texas TX Galveston County 48 167 724700 2 630 810 1230 65.855 15000US481677235022 Block Group 2, Census Tract 7235.02, Galveston County, Texas TX Galveston County 48 167 723502 2 380 955 2940 32.488 15000US481677229002 Block Group 2, Census Tract 7229, Galveston County, Texas TX Galveston County 48 167 722900 2 450 685 1205 56.855 15000US481677261001 Block Group 1, Census Tract 7261, Galveston County, Texas TX Galveston County 48 167 726100 1 215 425 1460 29.119 15000US481677234003 Block Group 3, Census Tract 7234, Galveston County, Texas TX Galveston County 48 167 723400 3 370 555 2150 25.819				+ '+								
15000US481677235022 Block Group 2, Census Tract 7235.02, Galveston County, Texas TX Galveston County 48 167 723502 2 380 955 2940 32.483 15000US481677229002 Block Group 2, Census Tract 7229, Galveston County, Texas TX Galveston County 48 167 722900 2 450 685 1205 56.853 15000US481677261001 Block Group 1, Census Tract 7261, Galveston County, Texas TX Galveston County 48 167 726100 1 215 425 1460 29.113 15000US481677234003 Block Group 3, Census Tract 7234, Galveston County, Texas TX Galveston County 48 167 723400 3 370 555 2150 25.813	-			· · · · · ·								
15000US481677229002 Block Group 2, Census Tract 7229, Galveston County, Texas TX Galveston County 48 167 722900 2 450 685 1205 56.855 15000US481677261001 Block Group 1, Census Tract 7261, Galveston County, Texas TX Galveston County 48 167 726100 1 215 425 1460 29.115 15000US481677234003 Block Group 3, Census Tract 7234, Galveston County, Texas TX Galveston County 48 167 723400 3 370 555 2150 25.815				-								
15000US481677261001 Block Group 1, Census Tract 7261, Galveston County, Texas TX Galveston County 48 167 726100 1 215 425 1460 29.119 15000US481677234003 Block Group 3, Census Tract 7234, Galveston County, Texas TX Galveston County 48 167 723400 3 370 555 2150 25.819				-								
15000US481677234003 Block Group 3, Census Tract 7234, Galveston County, Texas TX Galveston County 48 167 723400 3 370 555 2150 25.815				· · · · · · · · · · · · · · · · · · ·								
								1				
	15000054816//234003	block Group 3, Census Tract 7234, Galveston County, Texas	I I X	Gaiveston County	48	167	/23400	Totals	86.800	138.890	2150 271.450	25.81% 51.17%



C) Hurricane Harvey State Mitigation Competition Scoring Criteria Fort Bend County - Brazos River / Evacuation Route

Criteria

Question(s)	Criteria	Maximum Points	Self-Score
	County Composite Disaster Index	10 Points Possible	10
	Top 10%	10 Points	X
What is the project	Top 25%	8 Points	
service area's Composite	Top 75%	5 Points	
Disaster Index?	Bottom 25%	2 Points	
	Bottom 10%	0 Points	
	Prorated CDI rank	Calculated Points	
	Social Vulnerability Index	10 Points Possible	2
	High	10 Points	
What is the project	Medium High	8 Points	
service area's Social Vulnerability Index	Medium	5 Points	
(SoVI)?	Medium Low	2 Points	
	Low	0 Points	
	Prorated SoVI rank	Calculated Points	Х
	Per Capita Market Value	10 Points Possible	2
	Less than \$40,000.00	10 Points	
What is the project	\$40,000.01 - \$65,000.00	8 Points	
service area's Per Capita Market Value?	\$65,000.01 - \$100,000.00	5 Points	
	\$100,000.01 - \$250,000.00	2 Points	Х
	\$250,000.01 or greater	0 Points	
Does the project meet the	LMI National Objective	20 Points Possible	20
low-to moderate-income	Project meets LMI national objective	20 Points	X
(LMI) HUD National Objective?	Project does not meet LMI national objective	0 Points	
Is the must set toma	Project type Identified in Local Adopted Plan	5 Points Possible	5
Is the project type identified in a Local Adopted Plan?	Project type identified in local adopted plan	5 Points	Х
	Project type not identified	0 Points	
	Management Capacity	15 Points Possible	11.25
What is the applicant's management capacity?	No CDBG-DR contracts with GLO (management capacity assessment)	Up to 15 Points	



Question(s)	Criteria	Maximum Points	Self-Score	
	Performance on GLO CDBG-DR contract(s), programs and/or projects	Up to 15 Points	X	
What is the total project application amount per	Project Impact	25 Points Possible	15.99	1
total project beneficiaries?	Total project application amount per total project beneficiaries	15 Points	12	\$97
What is the percentage of project beneficiaries out of the total population within the applying jurisdiction(s)?	Percentage of total project beneficiaries out of the total population within a jurisdiction(s)	10 Points	3.99	
What percentage of	Leverage	5 Points Possible	5	
project costs being requested are coming from non-CDBG funding sources?	Non-CDBG Leverage (a minimum value of 1% of the CDBG-MIT funds requested)	5 Points	Х	
What mitigation or resiliency measures have	Mitigation/Resiliency Measures	5 Points Possible	5	
been taken by the applicant(s)?	Measures taken by the applicants(s)	5 Points	Х	
	Total Possible Points	105 Possible Points	76.23	
	Tie: Breaker: Higher Poverty Rate			

greater than this amount have been funded.